



FACILITIES GUIDE

GENERAL INFORMATION

General Information

CC Ship Channel Map

Inner Harbor Map

Outer Harbor Map

Harbor Bridge

<u>Port Executive</u> Administration Building

United States
Coast Guard

Enlargements

Corpus Christi Turning Basin

Avery Point Turning Basin

Chemical Turning Basin

Tule Lake Turning Basin

Viola Turning Basin

La Quinta Channel North Region

La Quinta Channel Central Region

<u>La Quinta Channel</u> <u>South Region</u>

<u>Ingleside Intracoastal</u> <u>Water Way</u>

Harbor Island

PUBLIC GENERAL CARGO FACILITIES

Cargo Dock 8

Cargo Dock 9

Cargo Dock 10

Cargo Dock 14

Cargo Dock 15

Cargo Dock 16

RO/RO Ramp

PUBLIC OIL DOCKS

Oil Dock 1

Oil Dock 2

Oil Dock 3

Oil Dock 4

Oil Dock 5

Oil Dock 6

Oil Dock 7

Oil Dock 8

Oil Dock 9

Oil Dock 10

Oil Dock 11

Oil Dock 12

Oil Dock 14

Oil Dock 15
Oil Dock 16

Oil Dock 50

LAYDOWN YARDS

Al Speight Military Rail Yard

Cheniere Storage Yard

La Quinta Storage Yard

North Bank Open Storage

Northside Open Storage Yard

North Side Terminal

Permian Yard

Rincon East Storage

Rincon West Storage

Southside Cargo Terminal Yard

OTHER PORT OWNED FACILITIES

Bulk Dock 1
Richard L. Bowers

Bulk Dock 2

Bulk Dock 3
Liquid Handling Facility

Bulk Material
Terminal

<u>Dave Throop</u> <u>Maintenance Facility</u>

Gulf Compress

Nueces River Rail Yard

Public Grain Elevator Dock

Rincon Industrial Park

Solomon P. Ortiz Center

West Barge Mooring Area

Whataburger Field and Parking

HARBOR ISLAND & GIWW

Harbor Island

Jewell Fulton Canal



Hydrographic Surveys



Index Alphabetical

DISCLAIMER: THE PORT OF CORPUS CHRISTI HAS NOT FIELD VERIFIED THE HORIZONTAL OR VERTICAL POSITION OF THE UTILITIES OR APPURTENANCES SHOWN ON THE FACILITIES GUIDE. UTILITIES PLACED ON THE ATTACHED FACILITIES GUIDE WERE SUPPLIED AS A FIELD AS-BUILT AND IS SHOWN AS A VISUAL AID ONLY. USE OF THE ATTACHED FACILITIES GUIDE FOR INFORMATION PURPOSES ONLY AND IS TO BE USED ONLY AT THE RECIPIENTS OWN RISK.

FACILITIES GUIDE General Information













Port Executive Administration Building

The Port of Corpus Christi administrative office is located at 400 Harbor Drive. Phone (361) 882-5633.

Harbormaster

The Harbormaster's Office handles dock assignments and operates the Port's Vessel Traffic Information System. Is staffed 24 hours a day. Phone (361) 882-1773.

Aransas-Corpus Christi Pilots

For current pilotage information contact the Aransas-Corpus Christi Pilots.

Phone (361) 888-6230 or (361) 749-5444. The pilot boat station is located in Port Aransas.

Texas Coastal Bend Railroad

Rail service at the port's public docks is provided by the Texas Coastal Bend Railroad. The TCBR provides switching service to the port and operates the TCBR Interchange Yard. Phone (361) 884-4019.

Channel Depth.

The channel has a depth of 47 feet at Mean Lower Low Water with an authorized depth of 54 feet (Under Construction). Water depths at each dock vary. Information on the current dock depth soundings for each public dock may be obtained by calling the PCCA Channel Development Group at (361) 885-6135.

Tidal Data

A normal tide is considered to be about 1.5 feet above Mean Lower Low Water (MLLW) in the Inner Harbor. Tidal range at Port Aransas is 1.9 feet. In the Inner Harbor the periodic tide is too small to be of any practical importance. Depths and elevations provided in this Guide refer to distances above or below Mean Lower Low Water unless noted otherwise. In this area Mean Lower Low Water (U.S. Corps of Engineers Datum) is 0.5 feet above the North American Vertical Datum of 1988 (NAVD 88). Strong winds from the southeasterly direction raise the water level in the western part of Corpus Christi Bay as much as 2 feet above normal while strong northerly winds will depress the water level as much as 1 foot. The prevailing wind during most of the year is from the southeast.

Bridge Clearances

The aerial clearance for the Inner Harbor is 137.5 feet above Mean High Water (MHW) for the Harbor Bridge. Mean High Water is 1.9 ft above Mean Low Tide. There are two highway bridges over the Gulf Intracoastal Waterway within the Port Authority fts district boundaries. The Nueces Bay Causeway has a clearance of 50 feet above Mean High Water . The Dale Miller Bridge at Aransas Pass has a clearance of 50 feet while the JFK Causeway Bridge clearance is 73 feet.

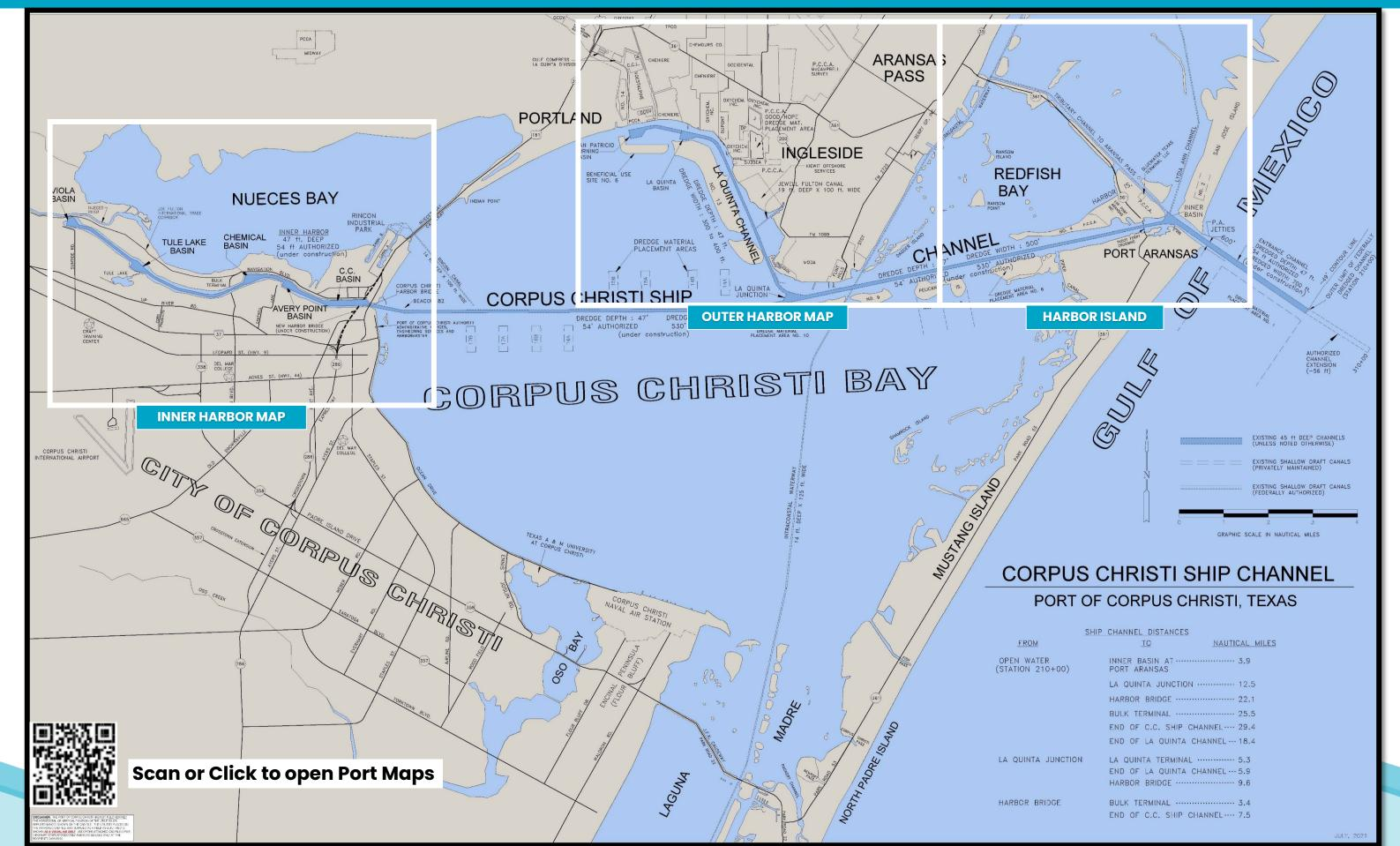
All land and shore protection owned and maintained by P.O.C.C.A. Potable water and piping owned and maintained by P.O.C.C.A. For current Dock Soundings, visit our website Hydrographic Surveys



FACILITIES GUIDE Corpus Christi Ship Channel Map







FACILITIES GUIDE Harbor Island





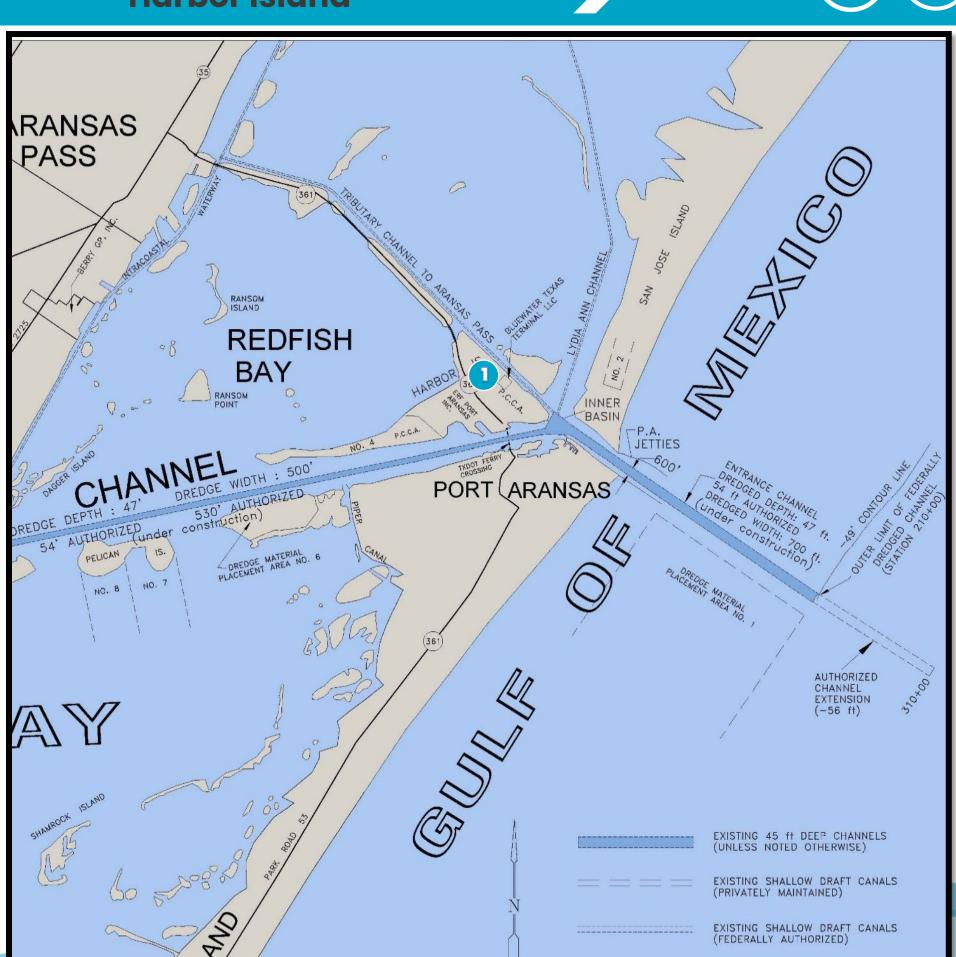
HARBOR ISLAND ENLARGMENT

1

Harbor Island

Back to reference map

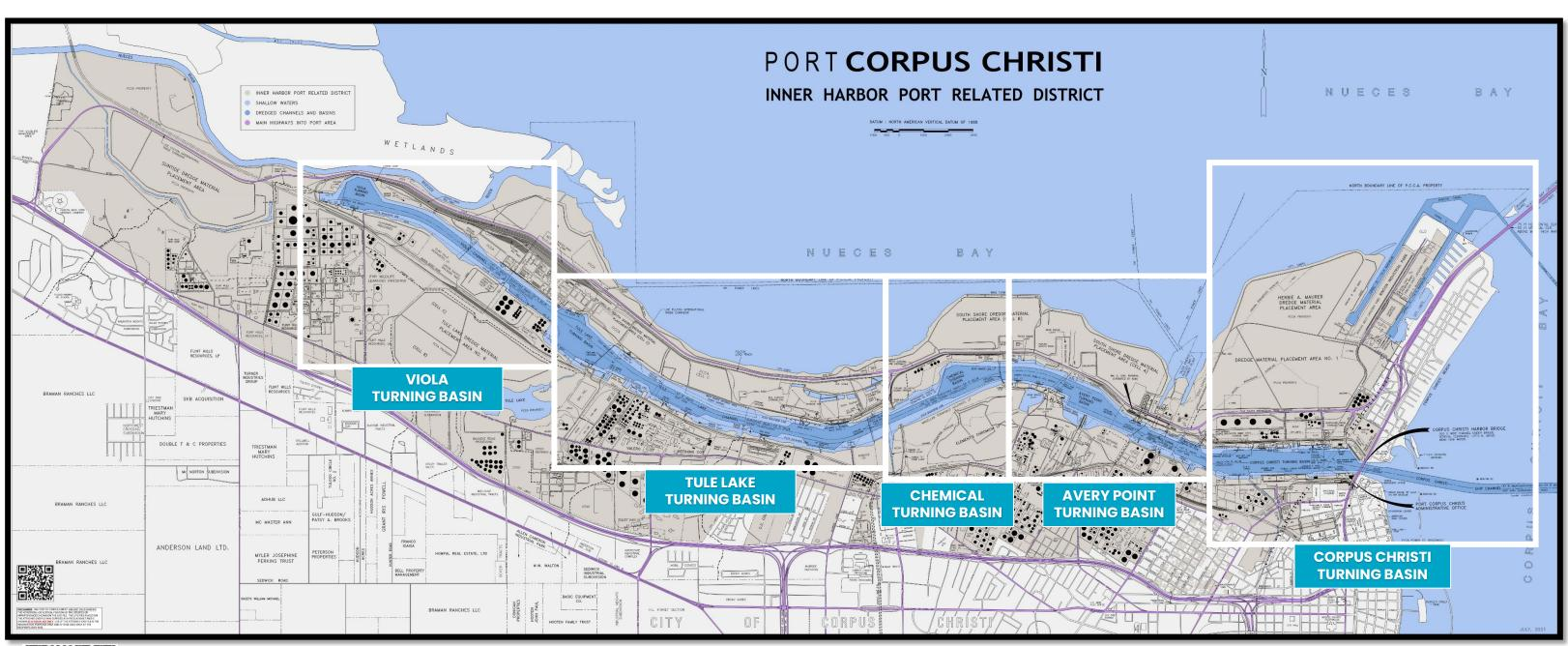
















FACILITIES GUIDE CORPUS CHRISTI TURNING BASIN





CORPUS CHRISTI TURNING BASIN ENLARGMENT

Cargo Dock 16
Oil Dock 12

Oil Dock 15

North Bank Open Storage

Oil Dock 16

6 <u>United States</u> <u>Coast Guard</u>

7 <u>Cargo Dock 15</u>

Cargo Dock 14

9 <u>Cargo Dock 8</u>

Southside Cargo
Terminal Yard

Oil Dock 2

Permian Yard

Oil Dock 1

Al Speight Military Rail Yard

Whataburger Field and Parking

Dave Throop

Maintenance Facility

Cargo Dock 10

Northside Open Storage yard

Solomon P. Ortiz Center

Port Executive
Administration Building

21 RO/RO Ramp

22 <u>Cargo Dock 9</u>

23 <u>Harbor Bridge</u>

North Side Terminal

Cimbar Performance

Minerals Rincon

(Formerly TOR Minerals)

Rincon
(Superior Weighting)

Rincon
(Formerly Tx State
Aquarium Annex)

28 Rincon (West Storage)

29 <u>Rincon (East Storage)</u>

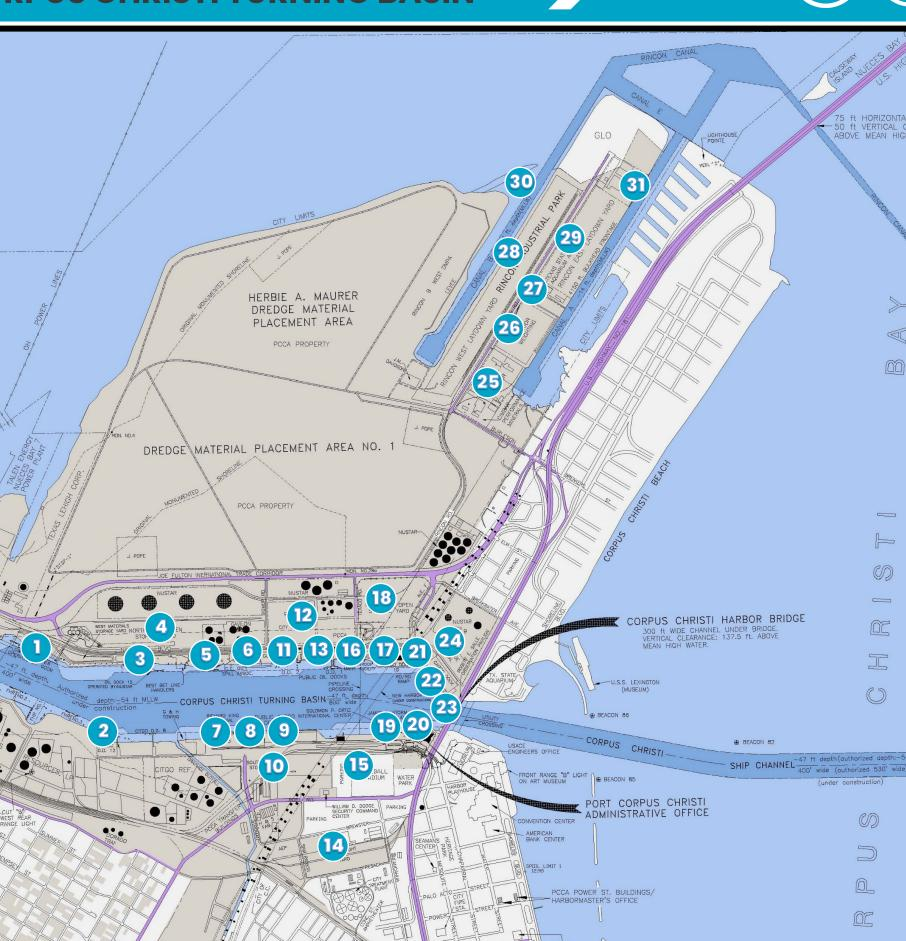
30 <u>Rincon Canal B</u>

31 Rincon Canal A

Back to reference map



14









DREDGE MAT

AVERY POINT TURNING BASIN ENLARGEMENT

Oil Dock 11

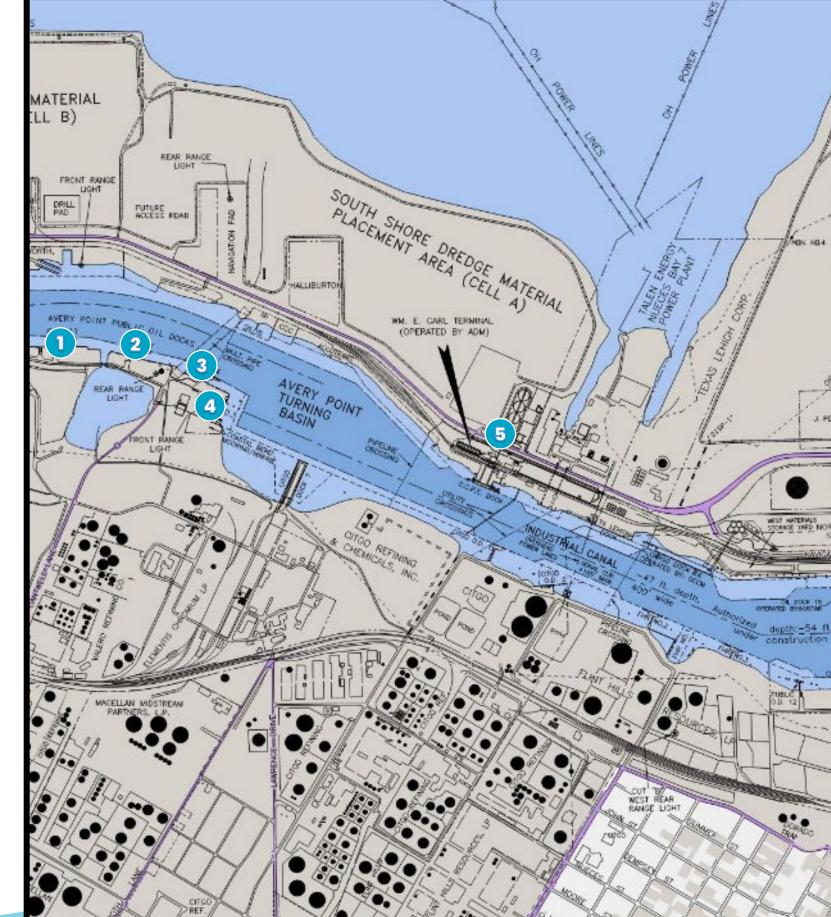
Oil Dock 7

Oil Dock 4

Oil Dock 3

Public Grain Elevator Dock

Back to reference map







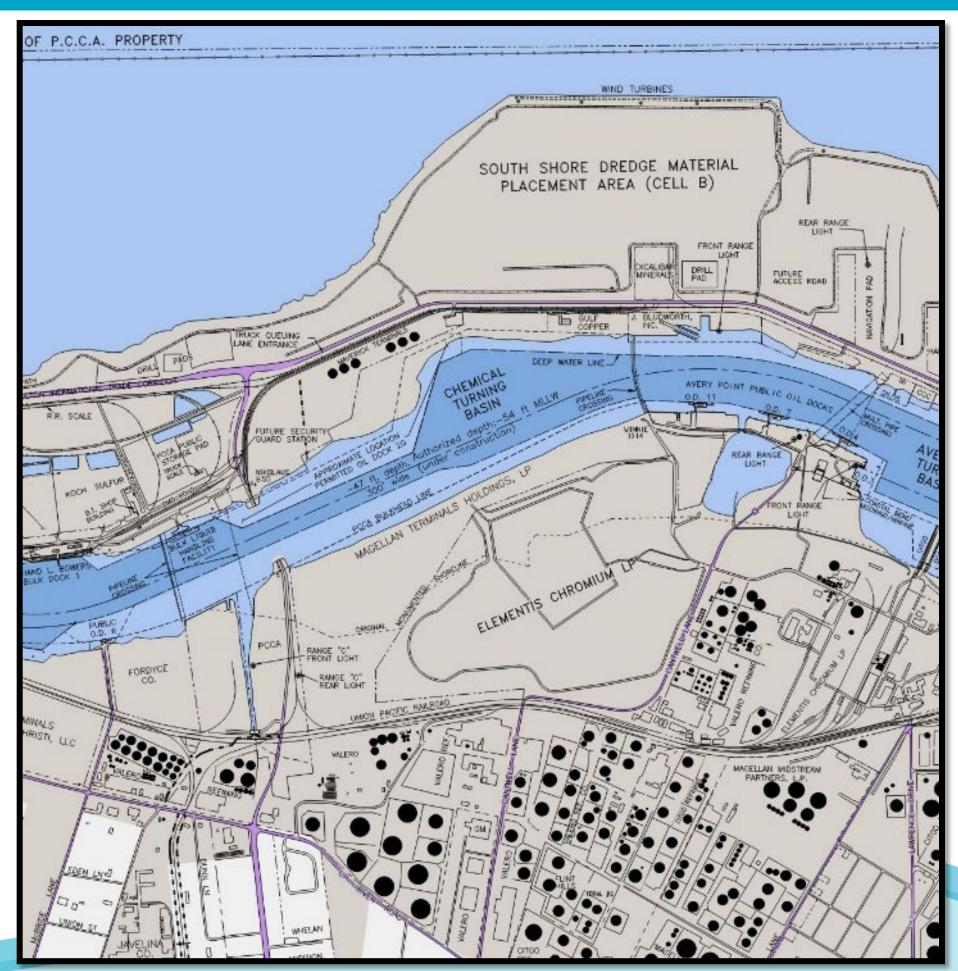






CHEMICAL TURNING BASIN ENLARGEMENT

Back to reference map





FACILITIES GUIDE TULE LAKE TURNING BASIN



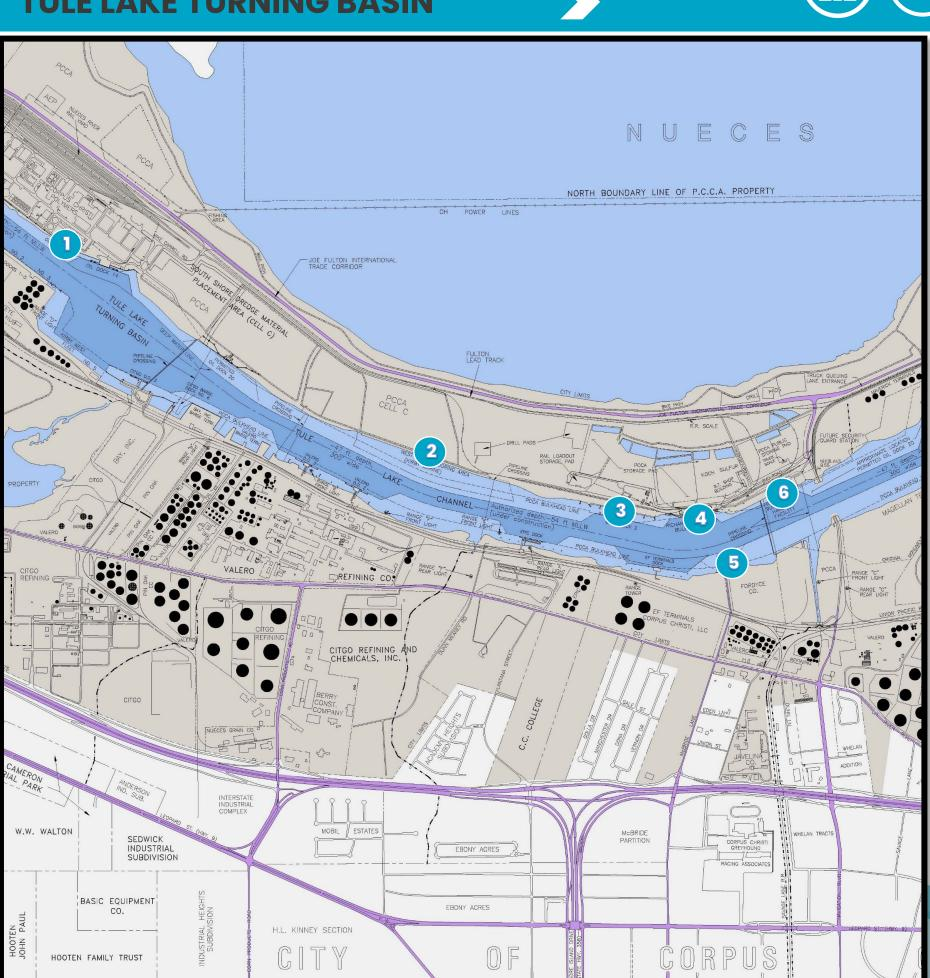


TULE LAKE TURNING BASIN ENLARGEMENT

- Oil Dock 14
- **West Barge Mooring Area**
- 3 Bulk Dock 2
- Bulk Dock 1
 Richard L. Bowers
- Oil Dock 6
- Bulk Dock 3
 Liquid Handling Facility

Back to reference map











VIOLA TURNING BASIN ENLARGEMENT

Oil Dock 10

Oil Dock 5

Oil Dock 9

Oil Dock 8

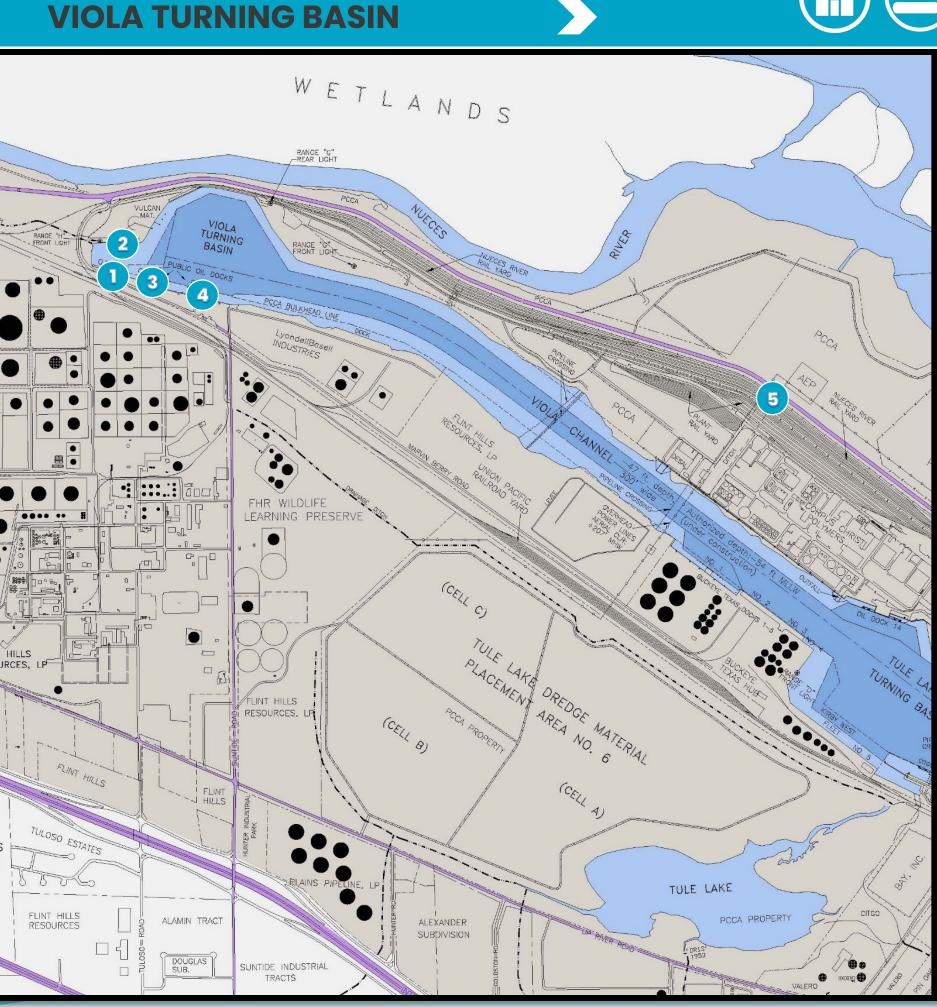
Nueces River Rail Yard

Back to reference map









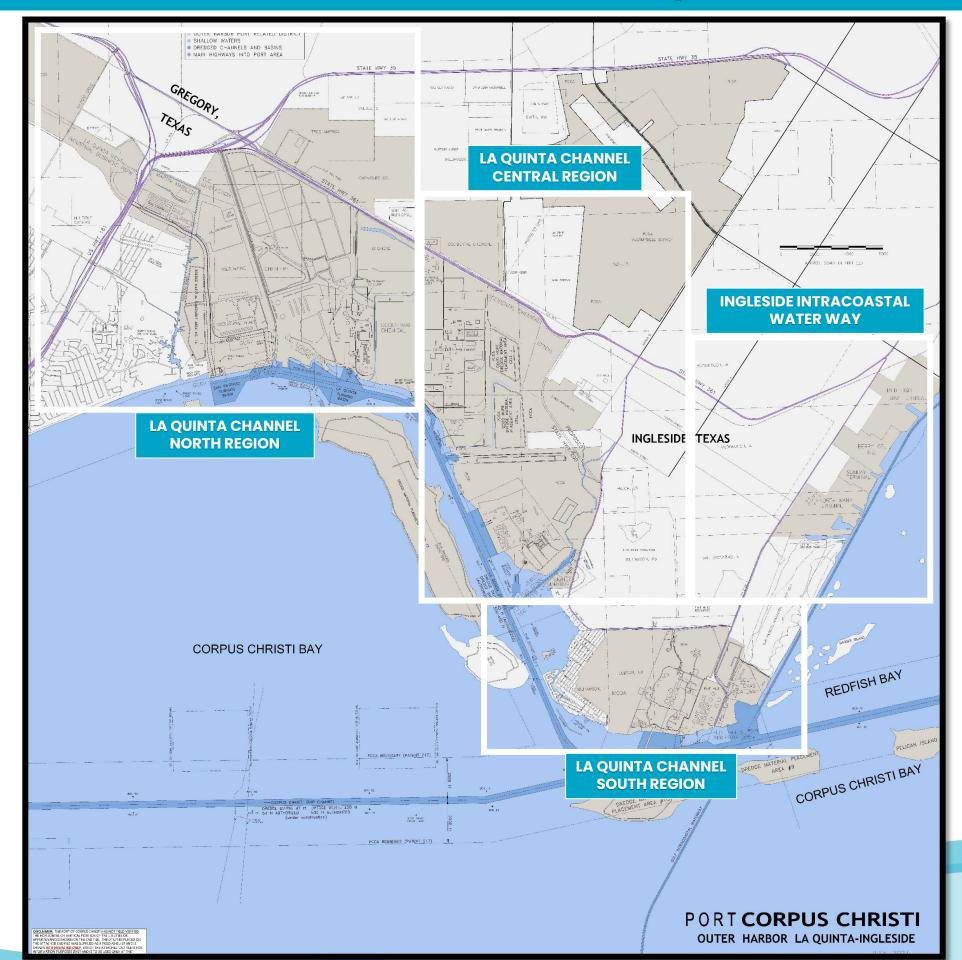


Ou

FACILITIES GUIDE Outer Harbor Map











FACILITIES GUIDE LA QUINTA CHANNEL NORTH REGION





LA QUINTA CHANNEL NORTH REGION

Gulf Compress

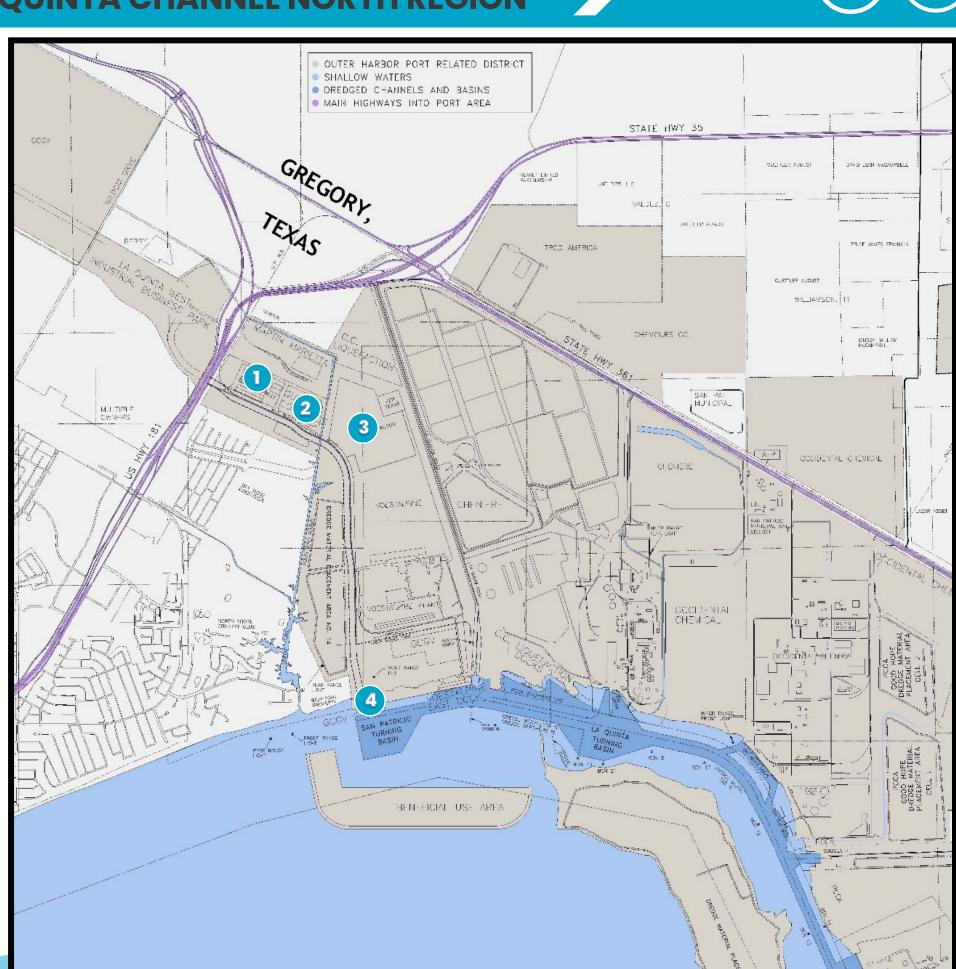
<u>La Quinta Storage Yard</u>

Cheniere Storage Yard

Oil Dock 50

Back to reference map







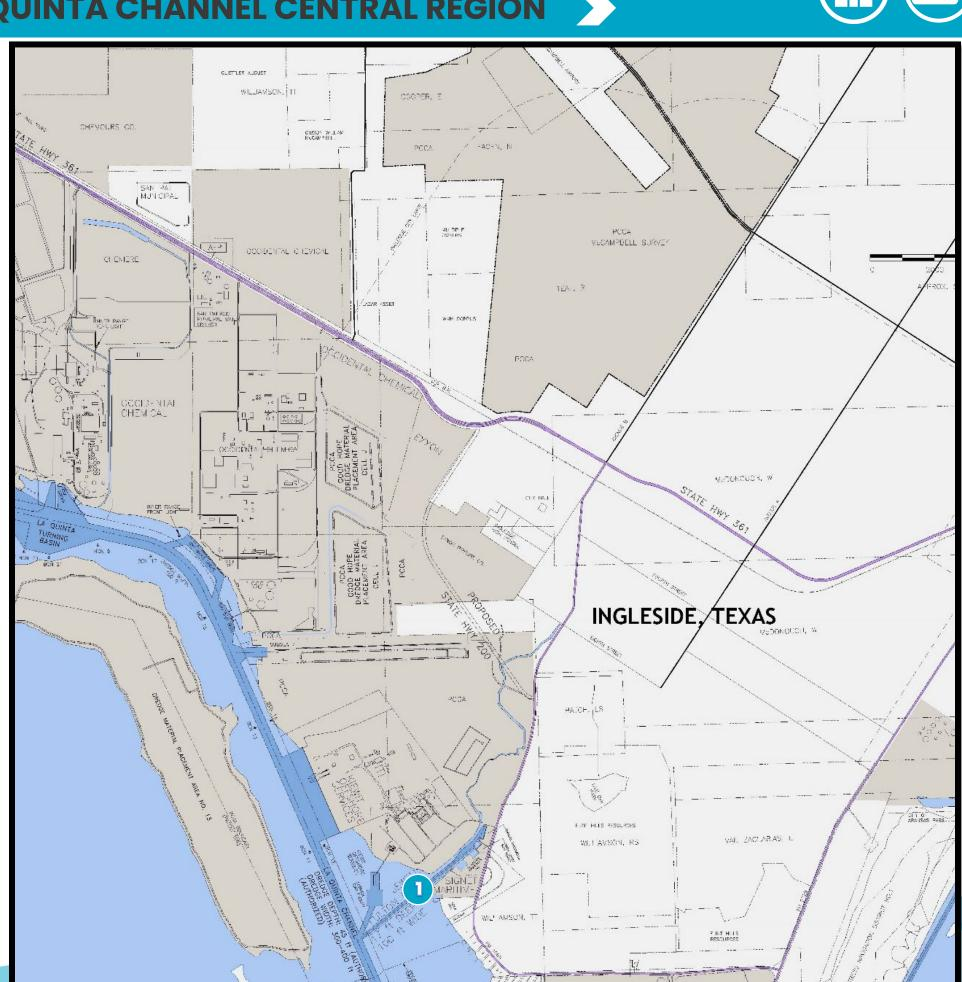


LA QUINTA CHANNEL CENTRAL REGION

Jewell Fulton Canal

Back to reference map







FACILITIES GUIDE LA QUINTA CHANNEL SOUTH REGION

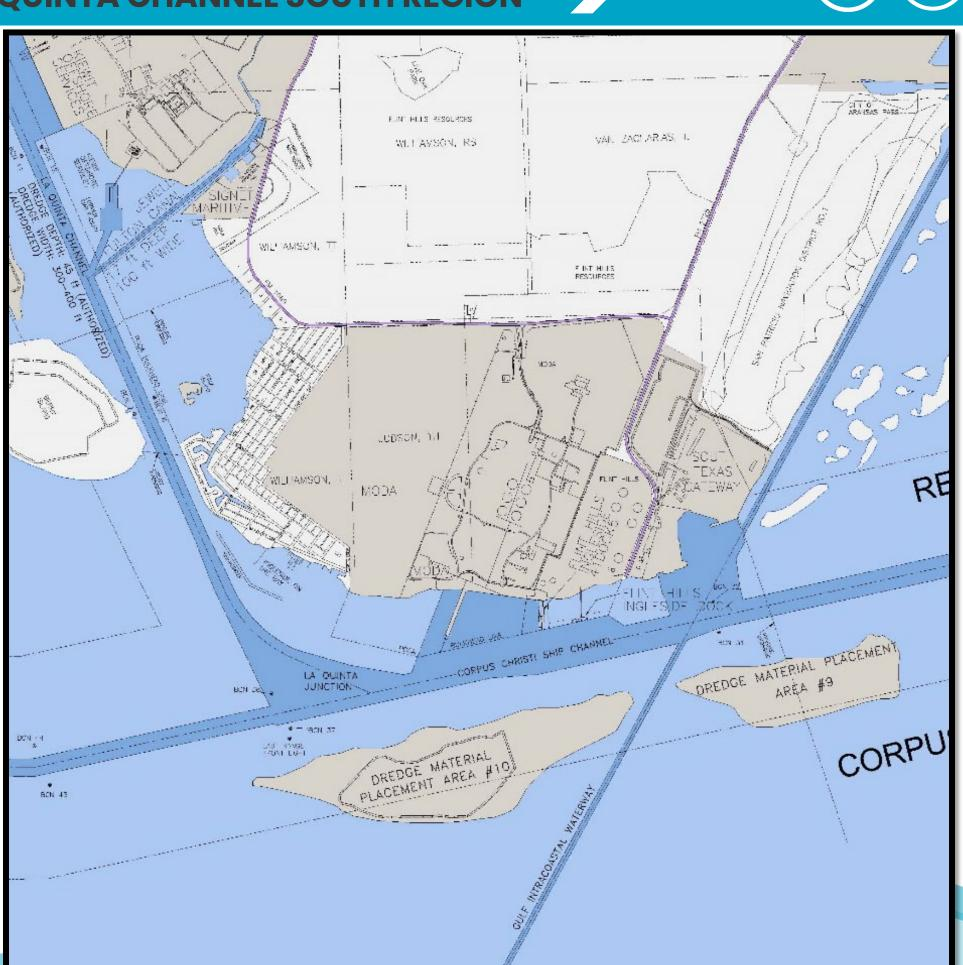




LA QUINTA CHANNEL SOUTH REGION

Back to reference map





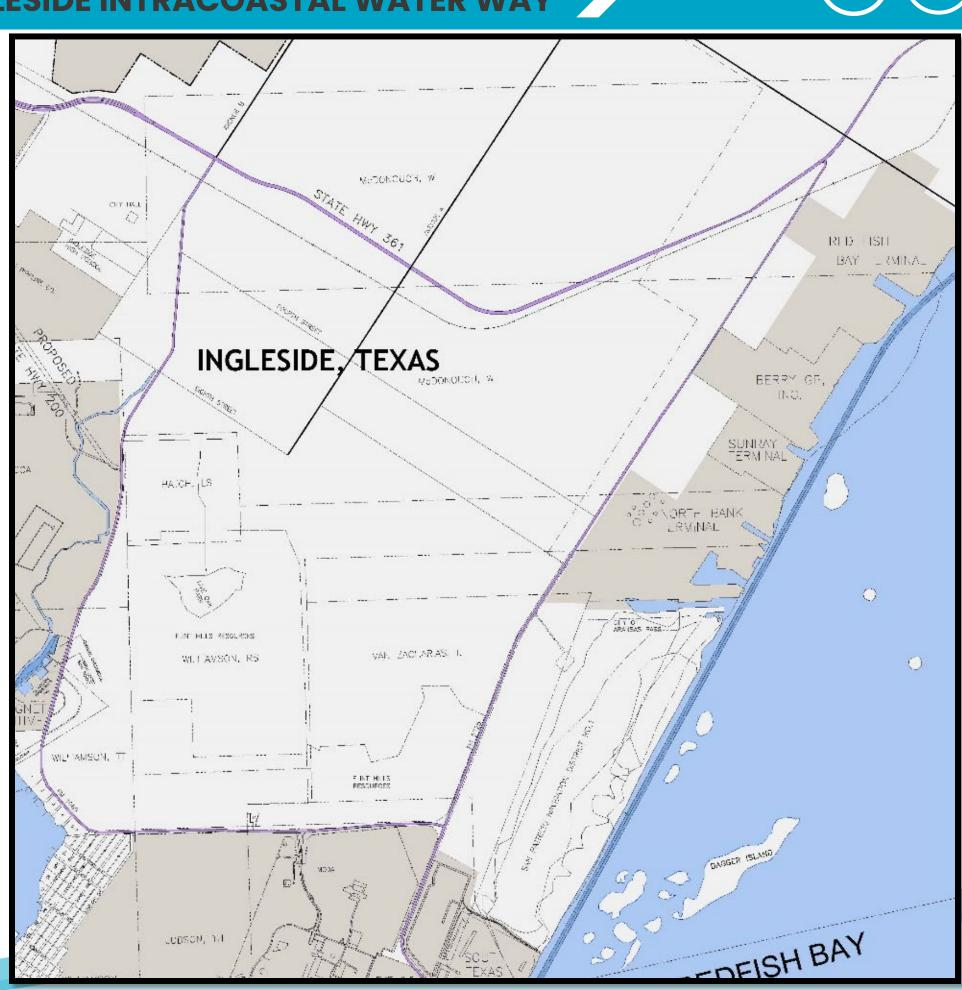
FACILITIES GUIDE INGLESIDE INTRACOASTAL WATER WAY













FACILITIES GUIDE Harbor Bridge














FACILITIES GUIDE Port Executive Administration Building








FACILITIES GUIDE United States Coast Guard






















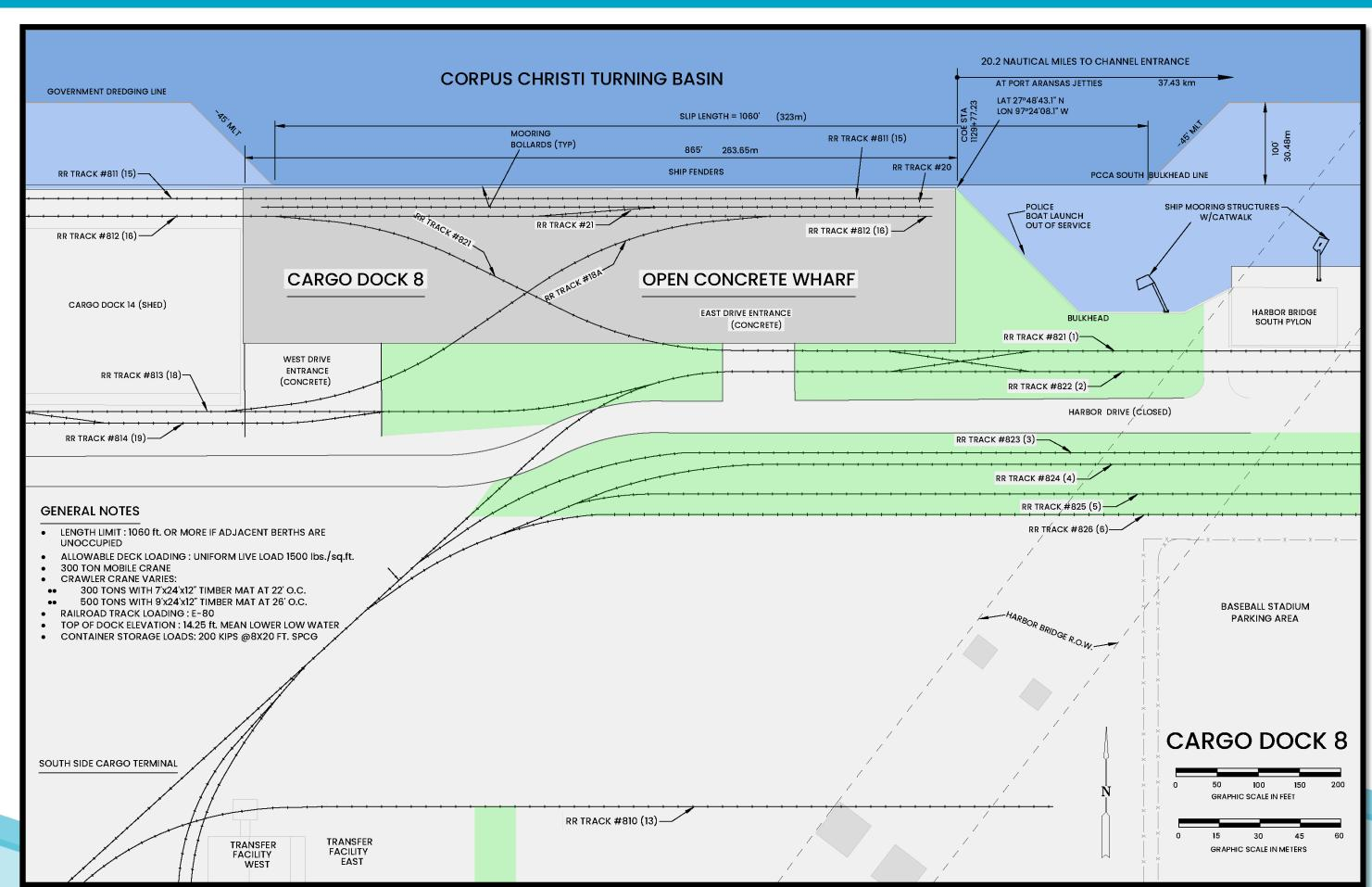




«















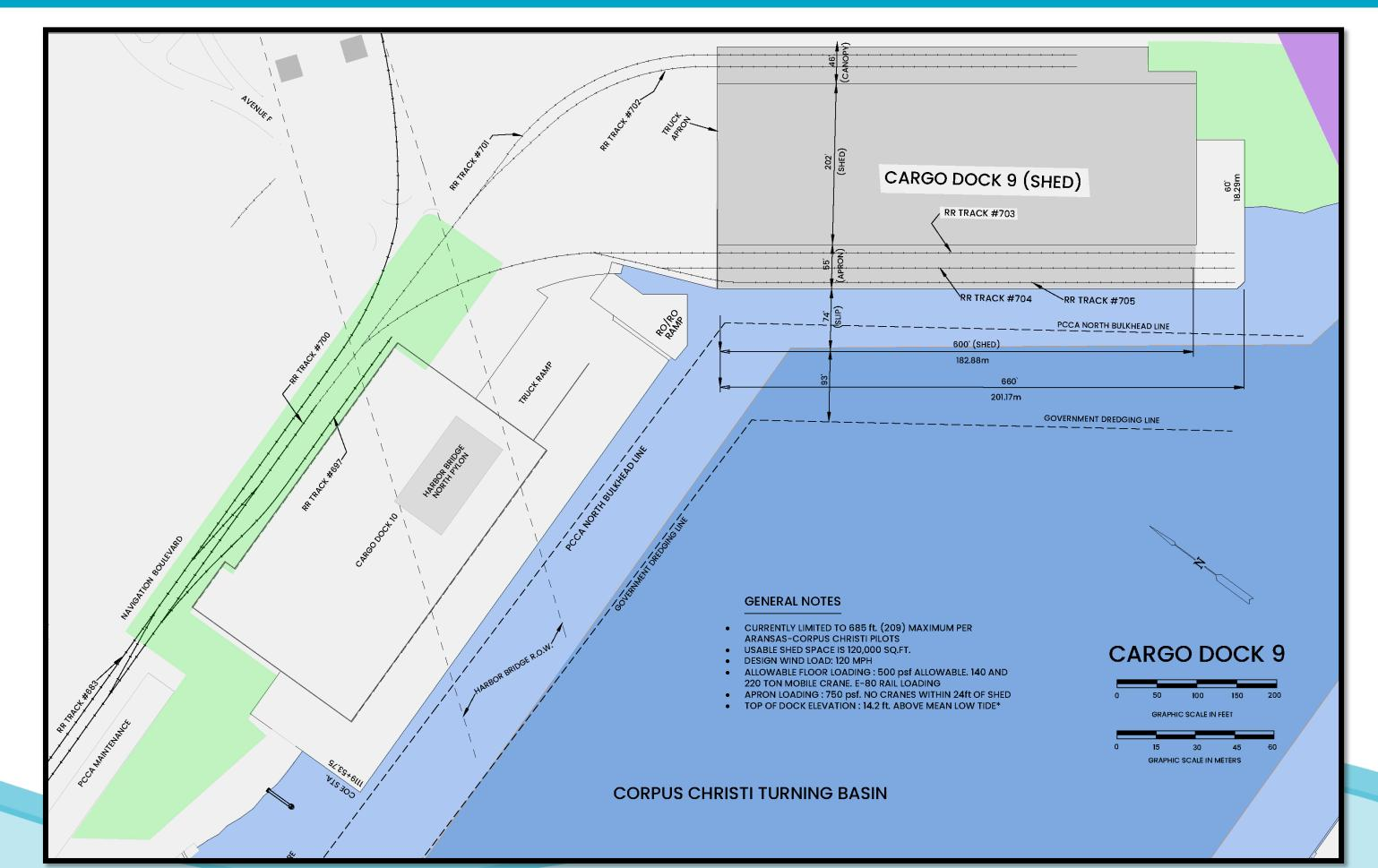
























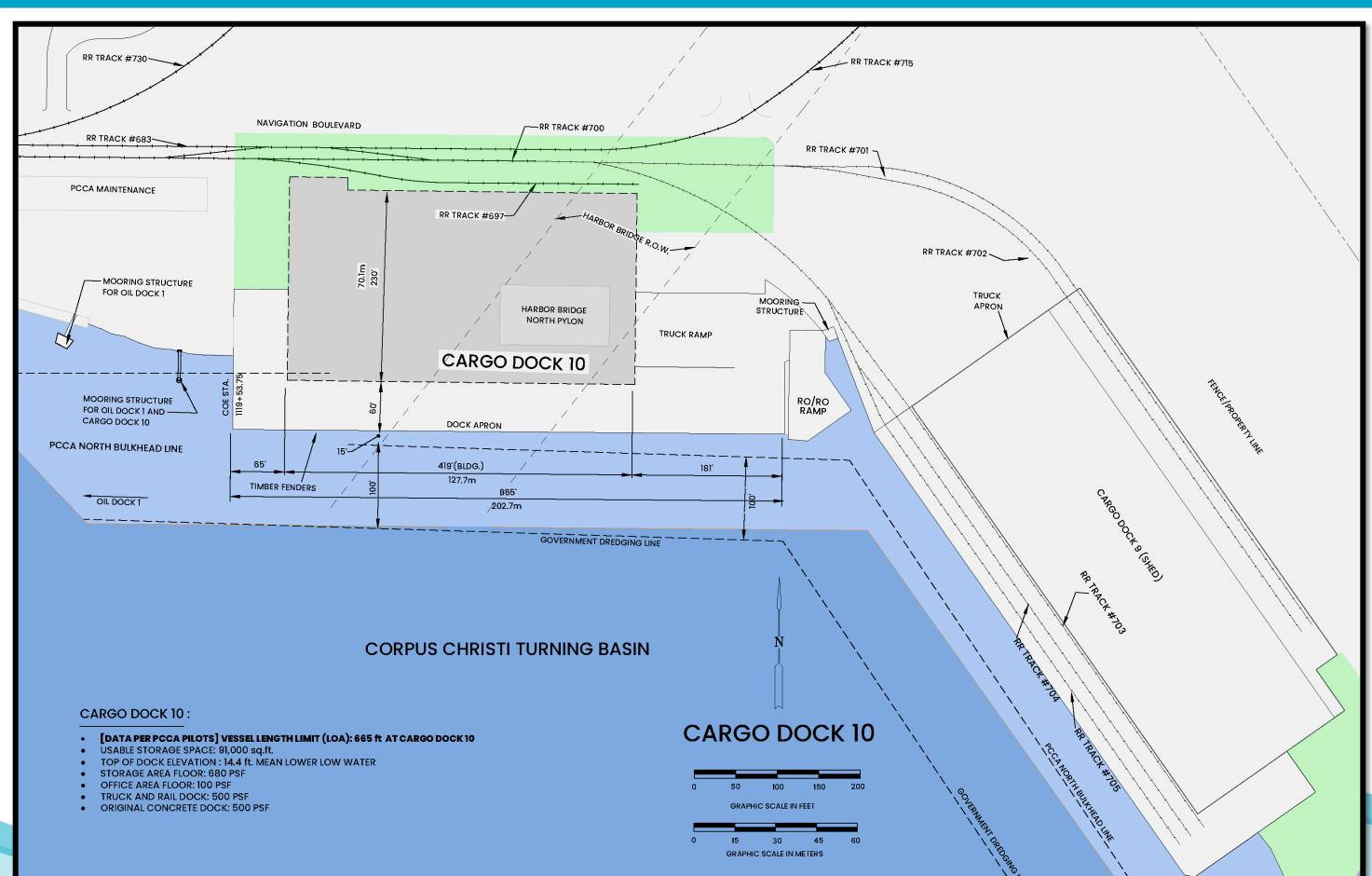






















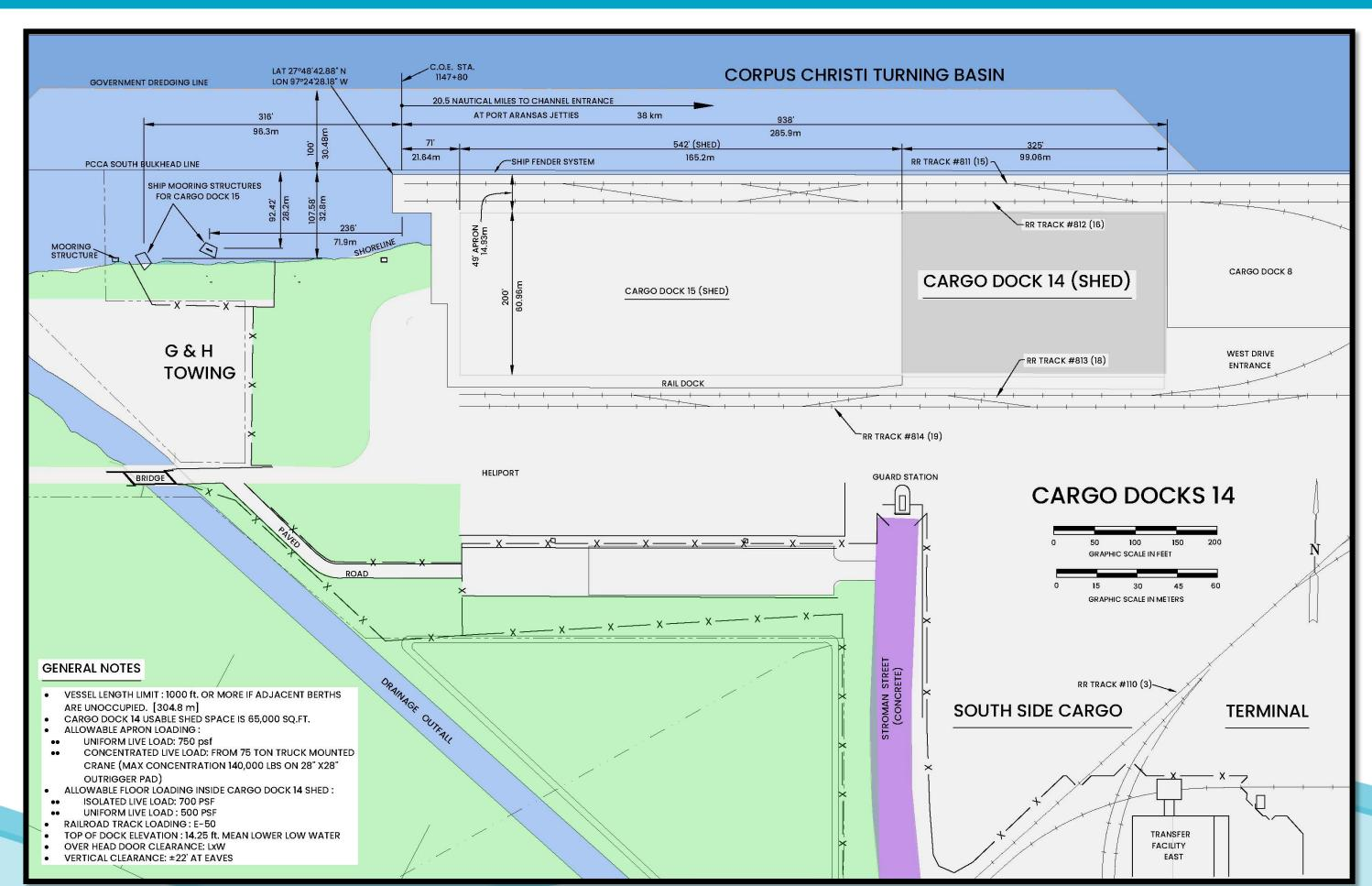






















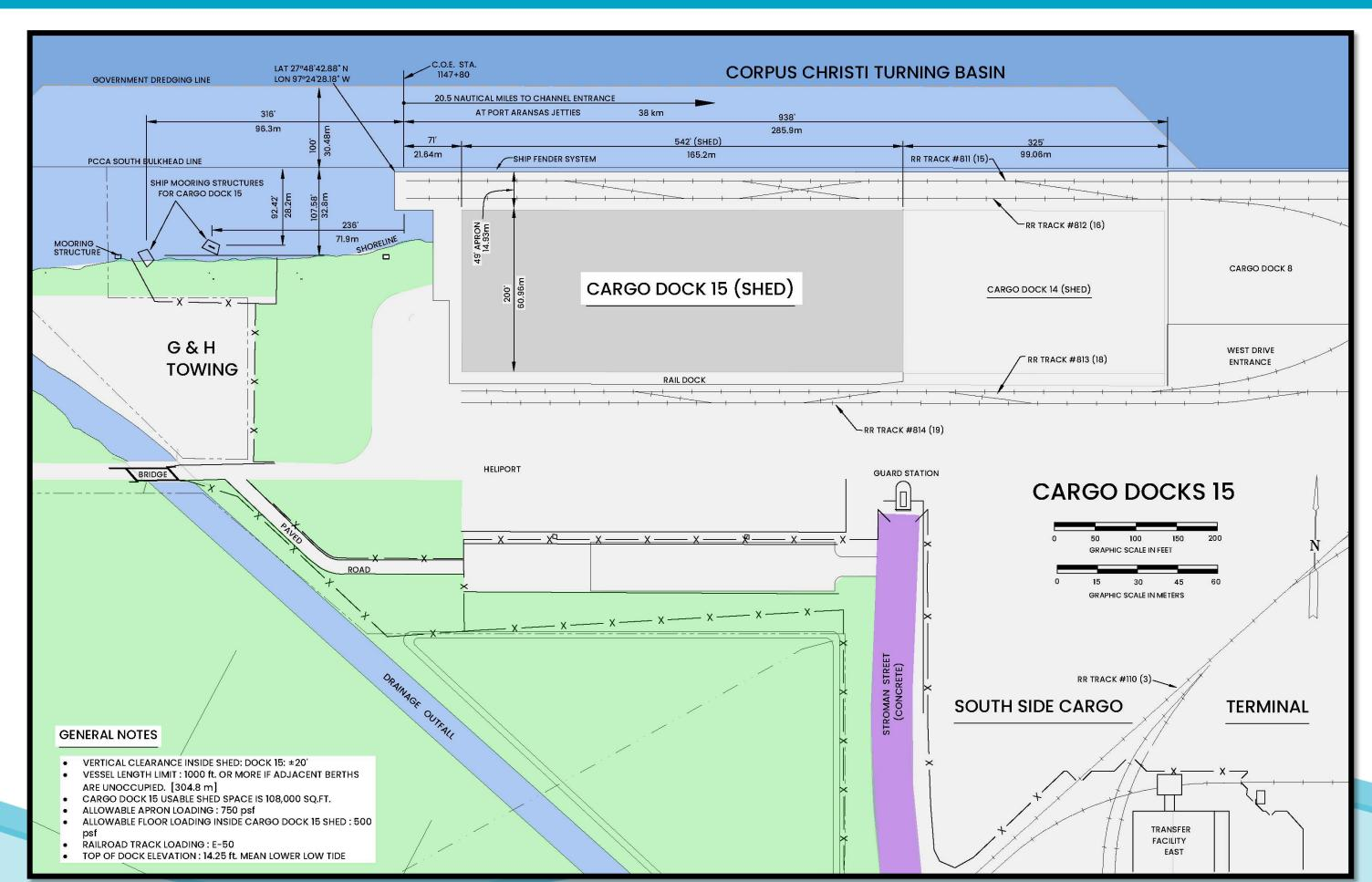
























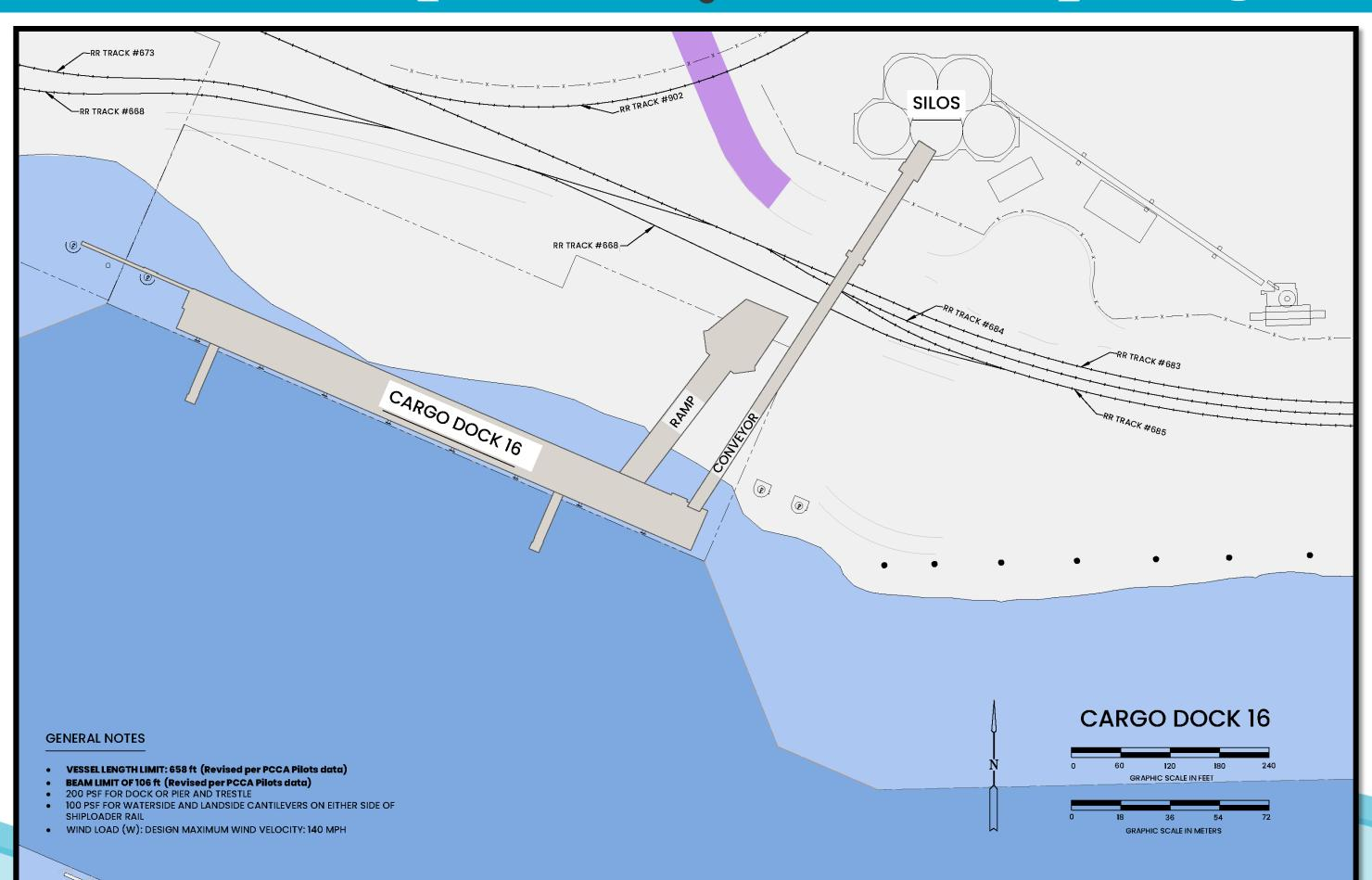






















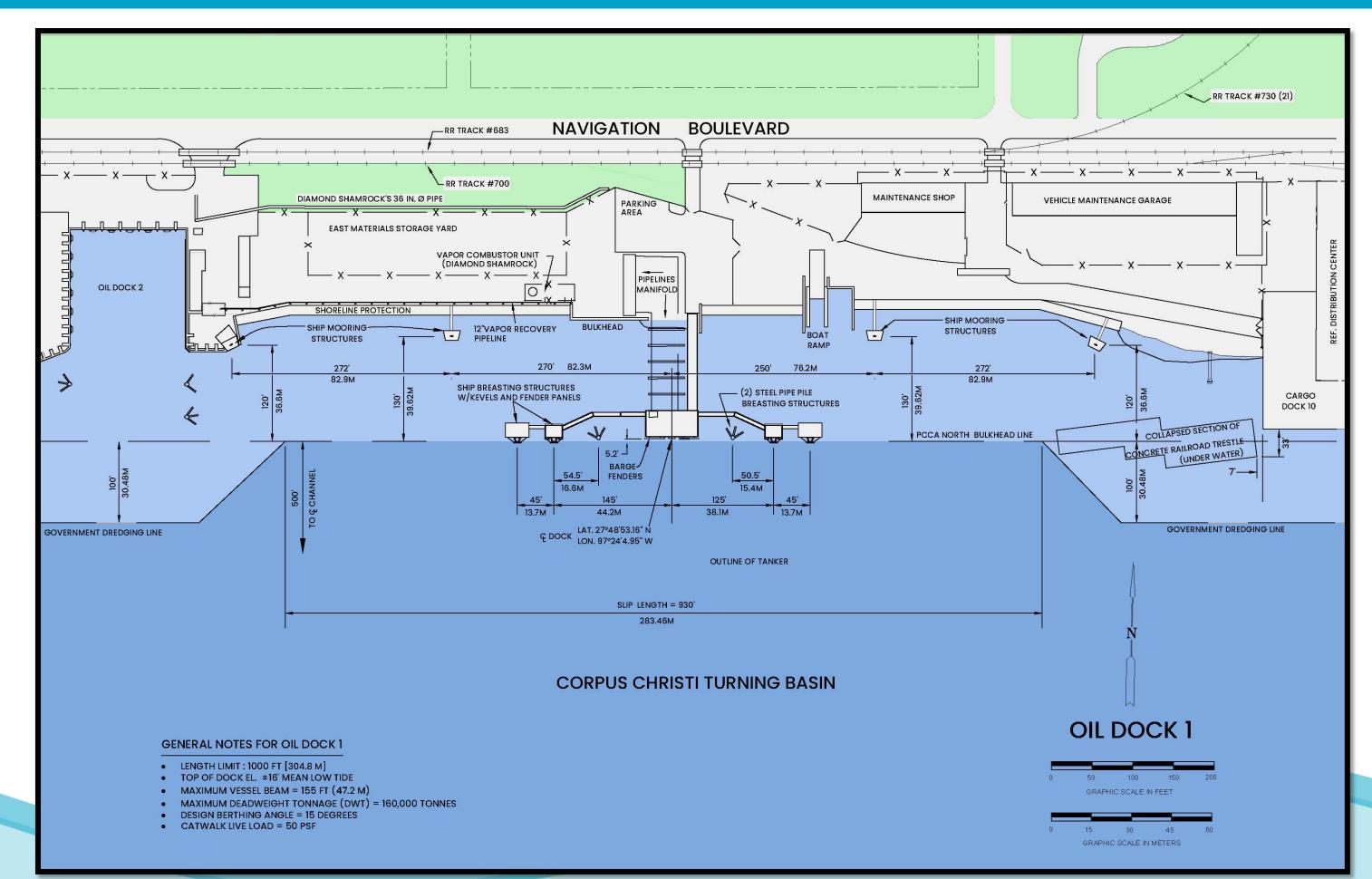
























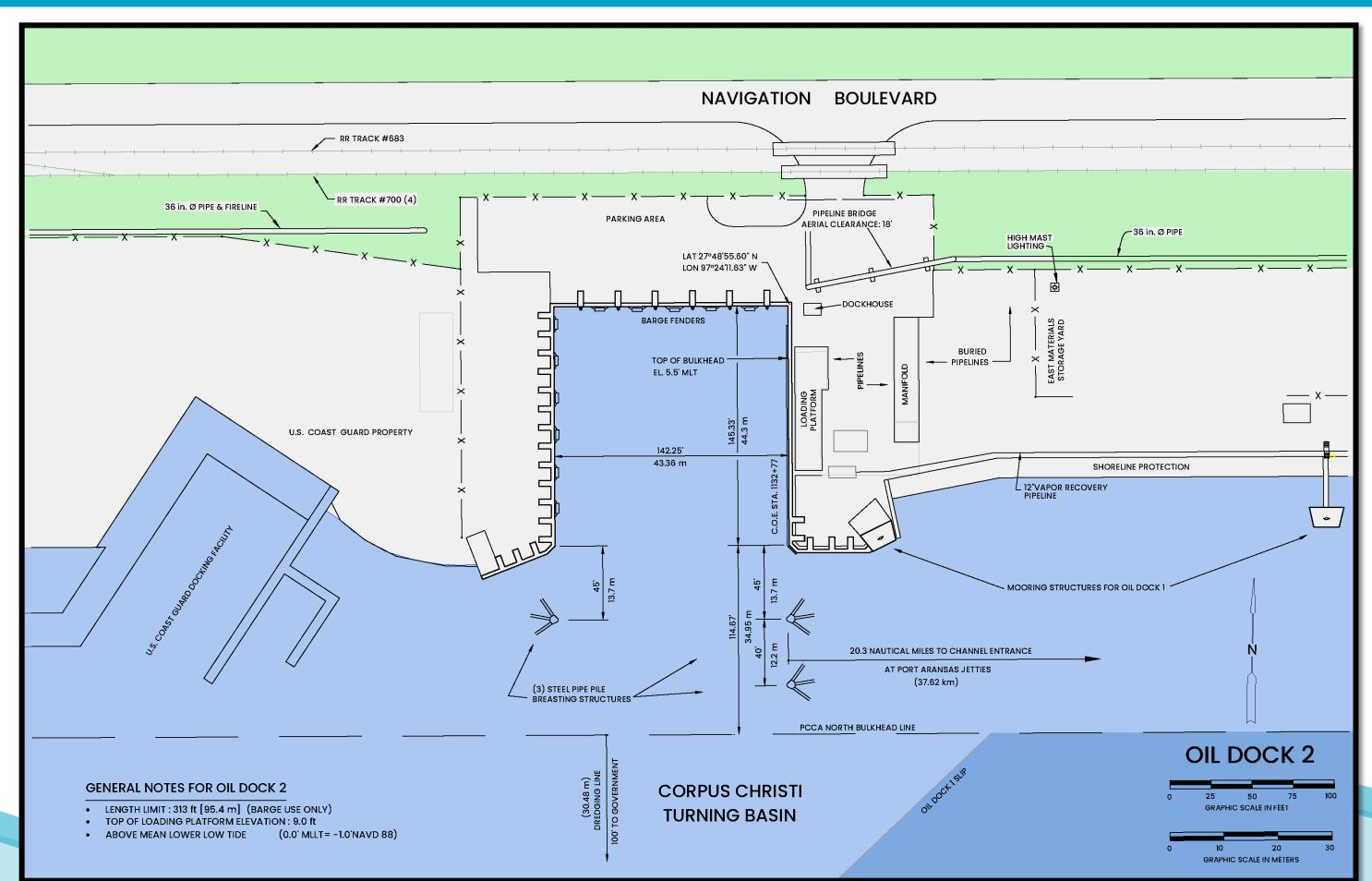




















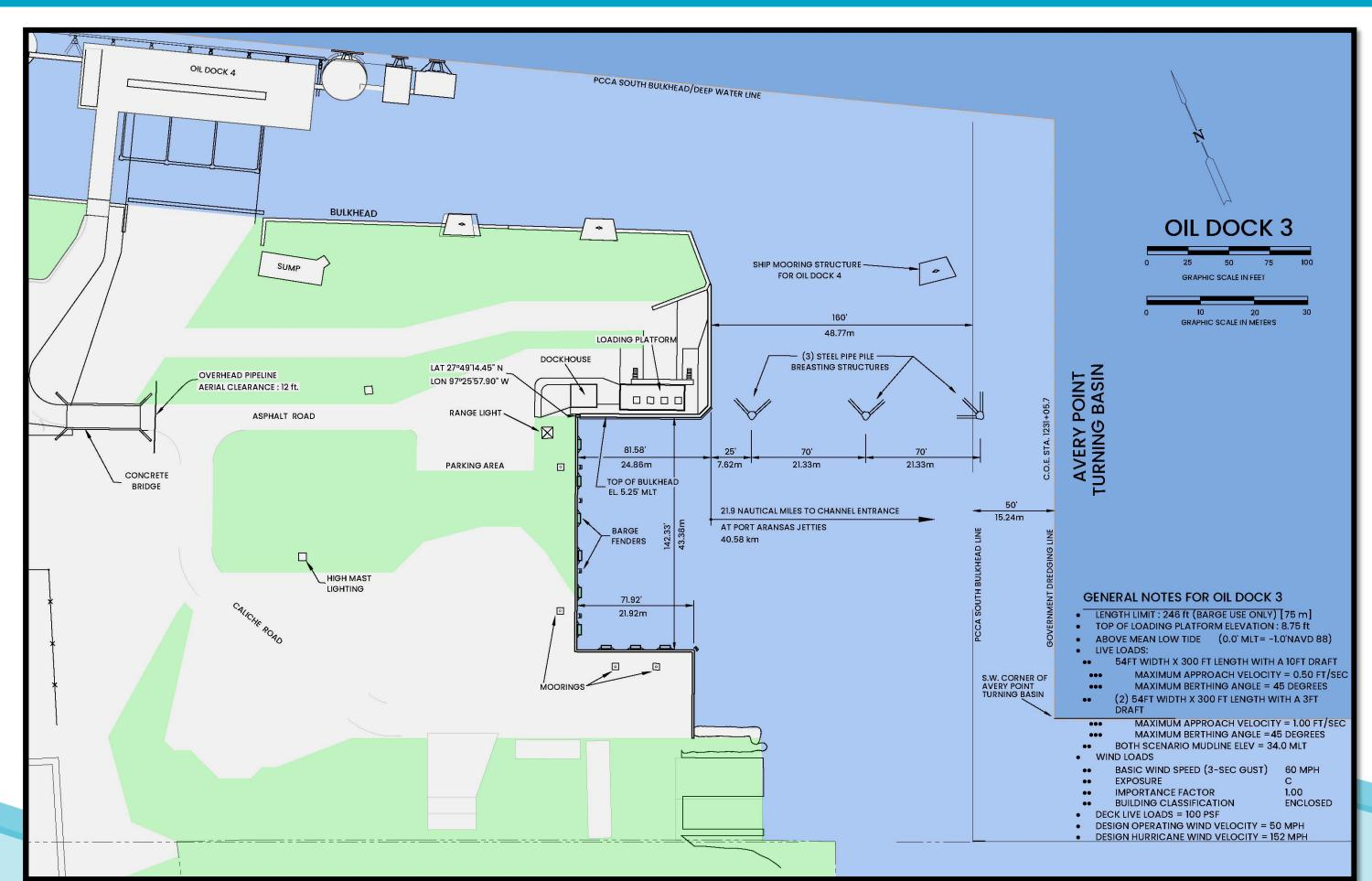






















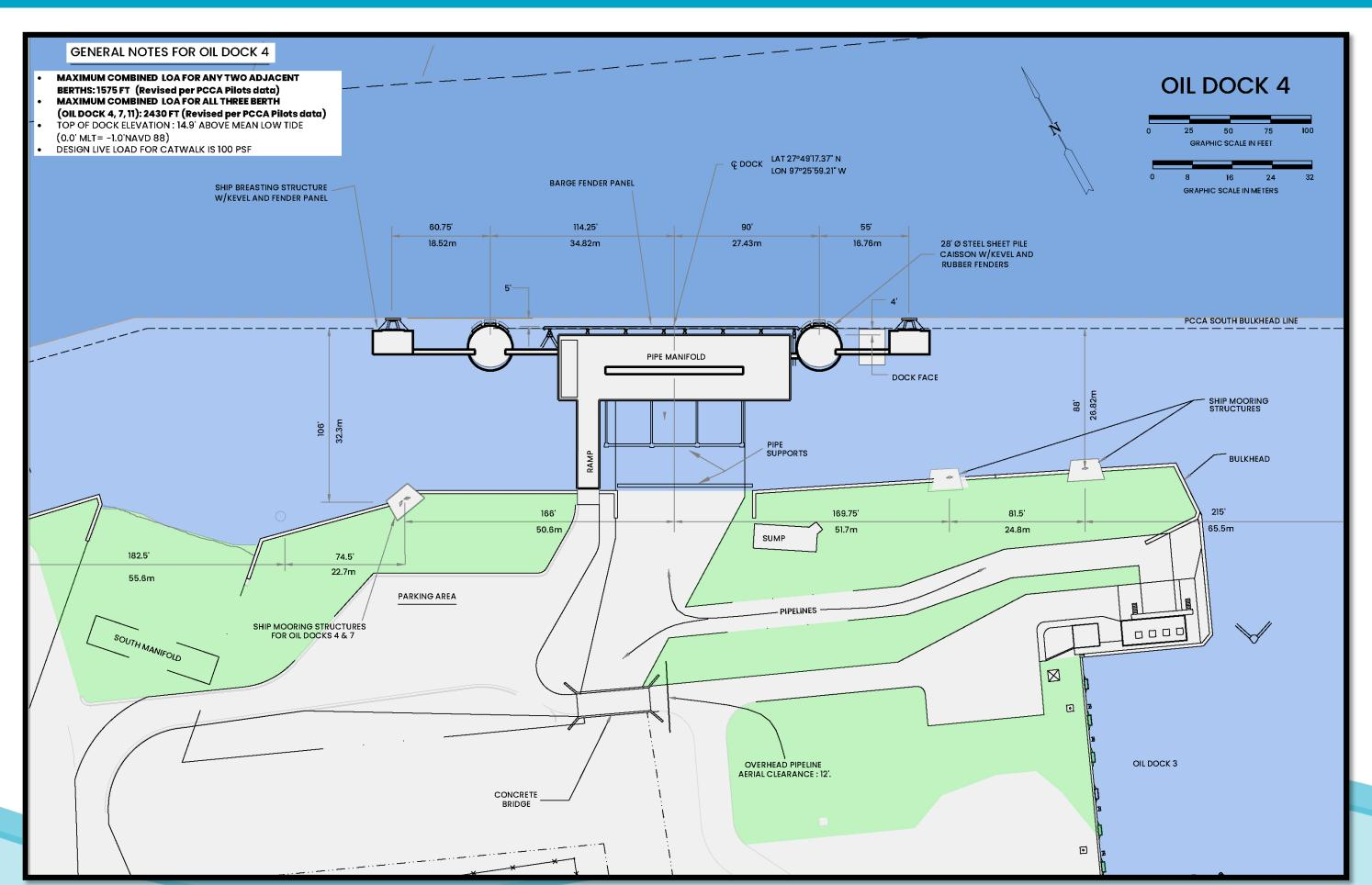





















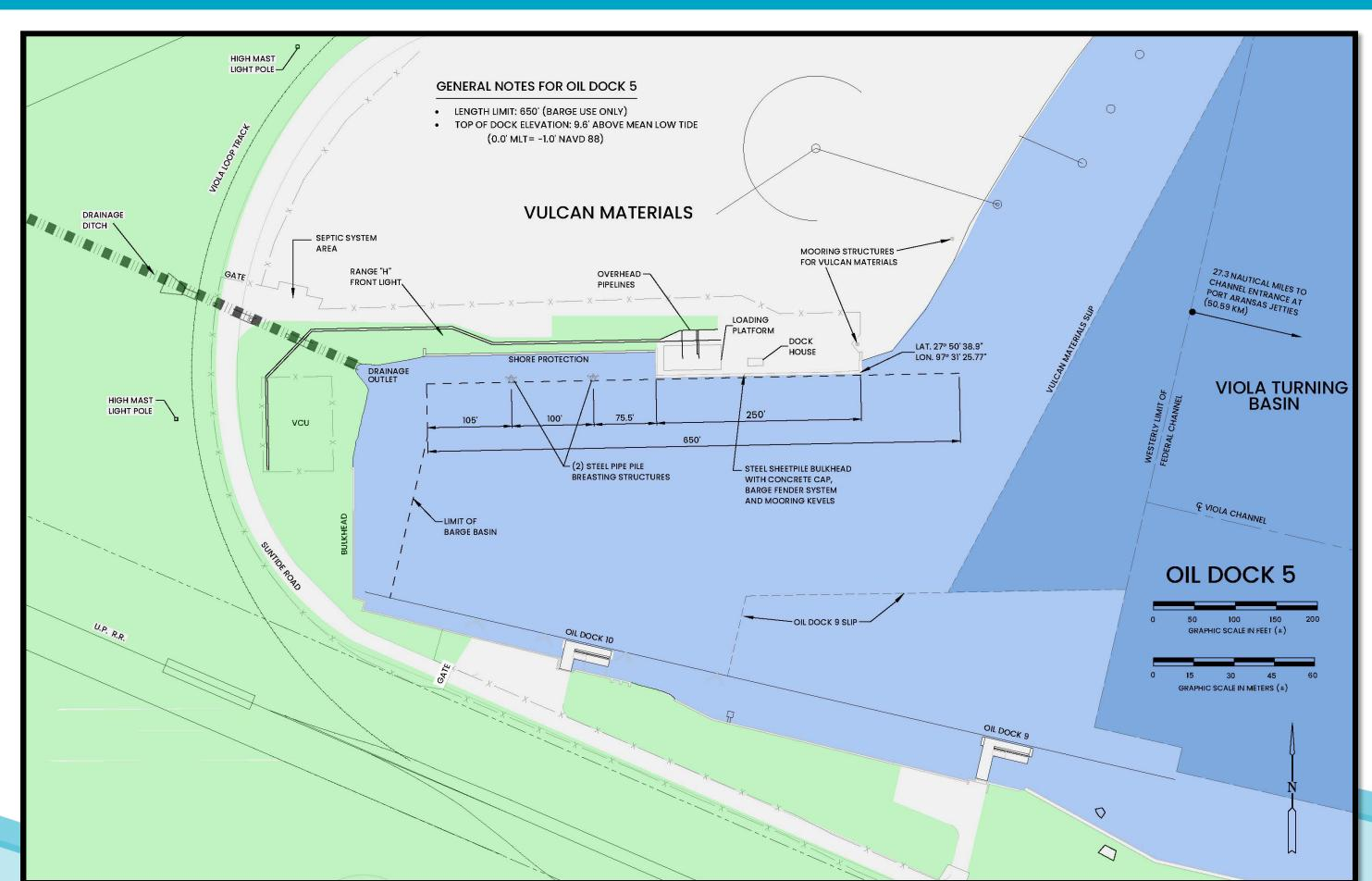





















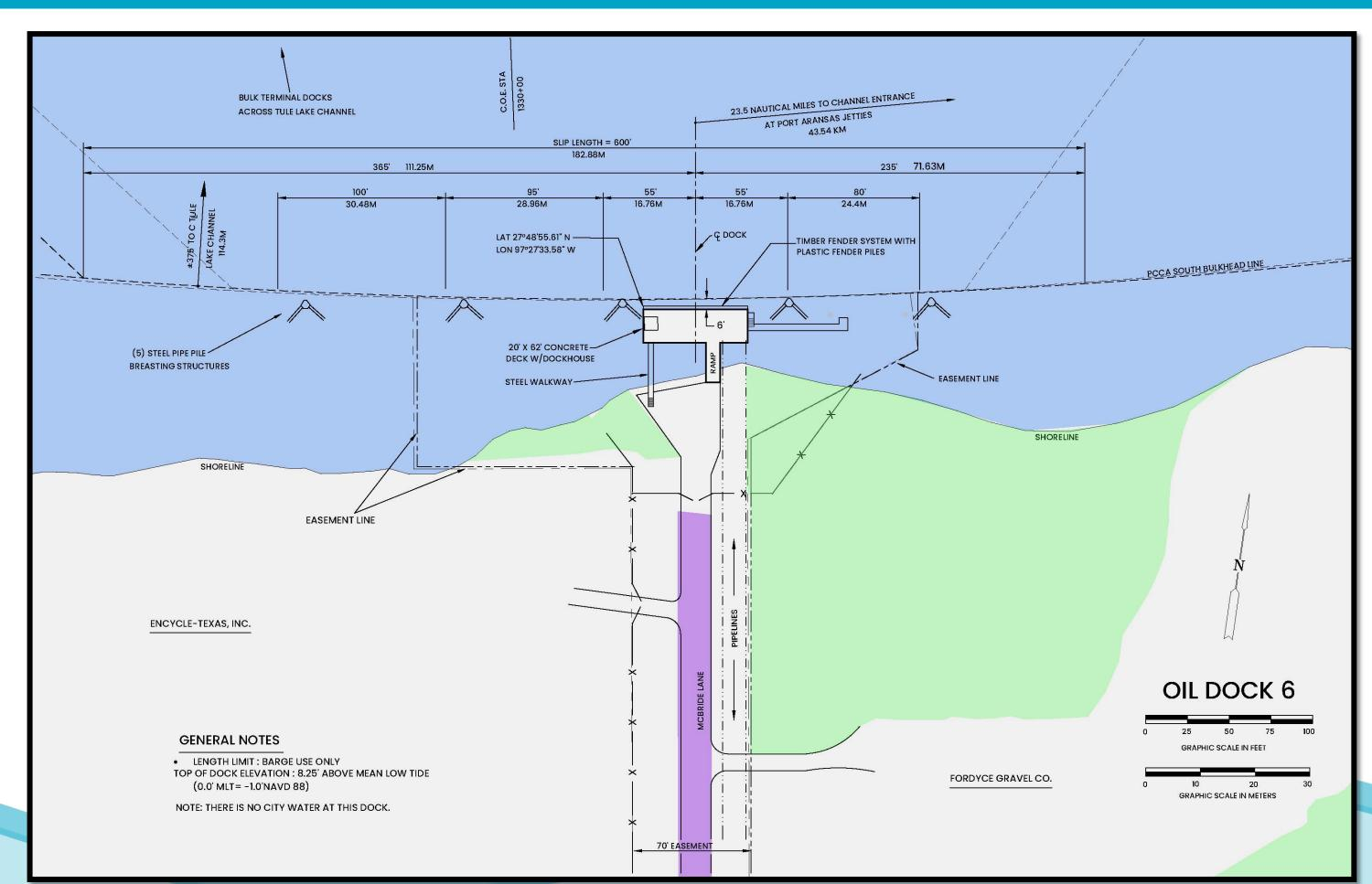




•





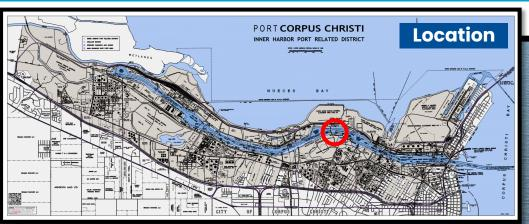












Oil Dock 7

Maximum combined LOA for any two adjacent berths: 1575 ft (Revised per PCCA Pilots data)

Maximum Combined LOA for all three berths (Oil Dock 4, 7, 11): 2430 ft (Revised per PCCA Pilots data)





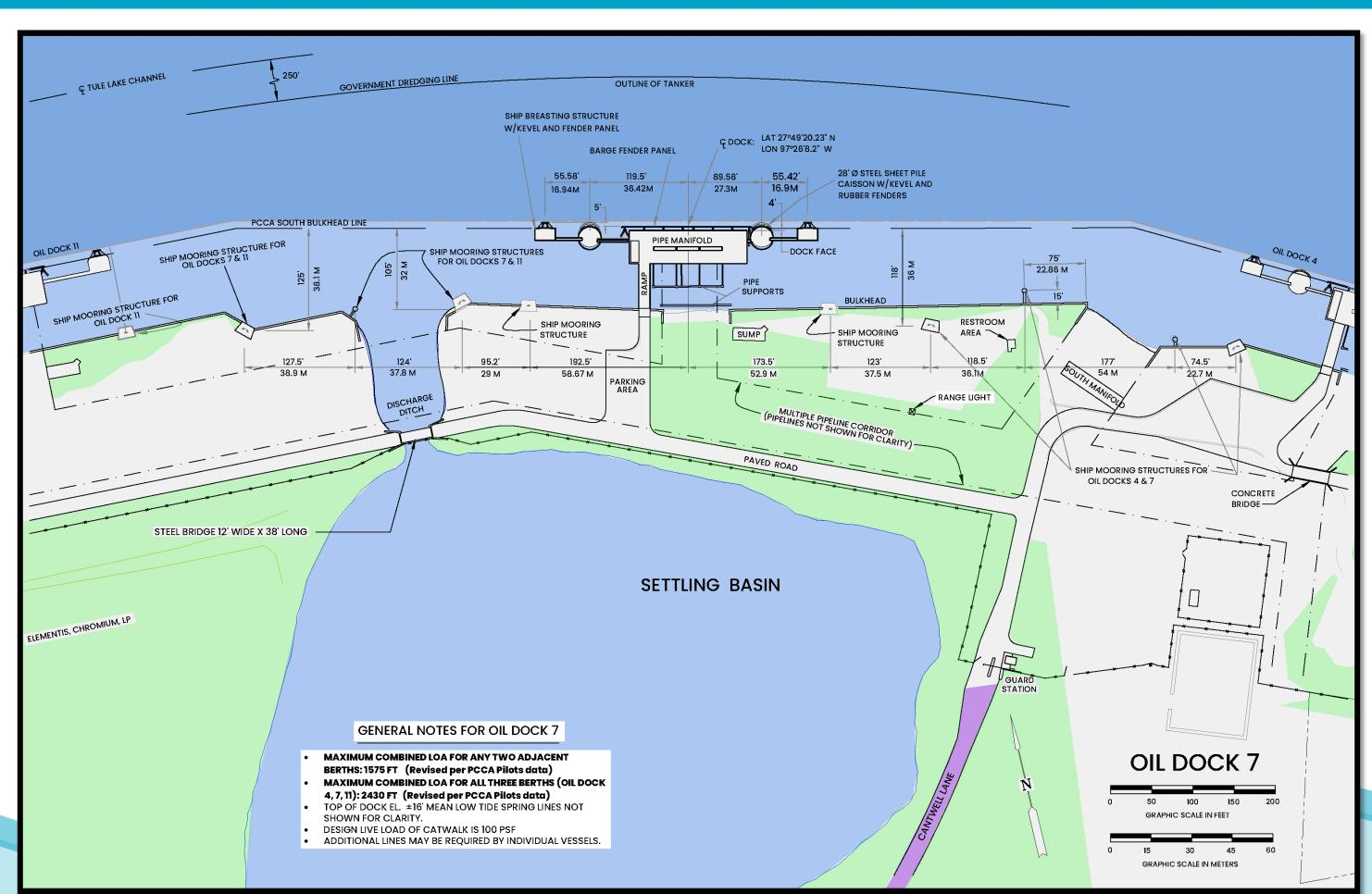
Hydrographic Surveys





















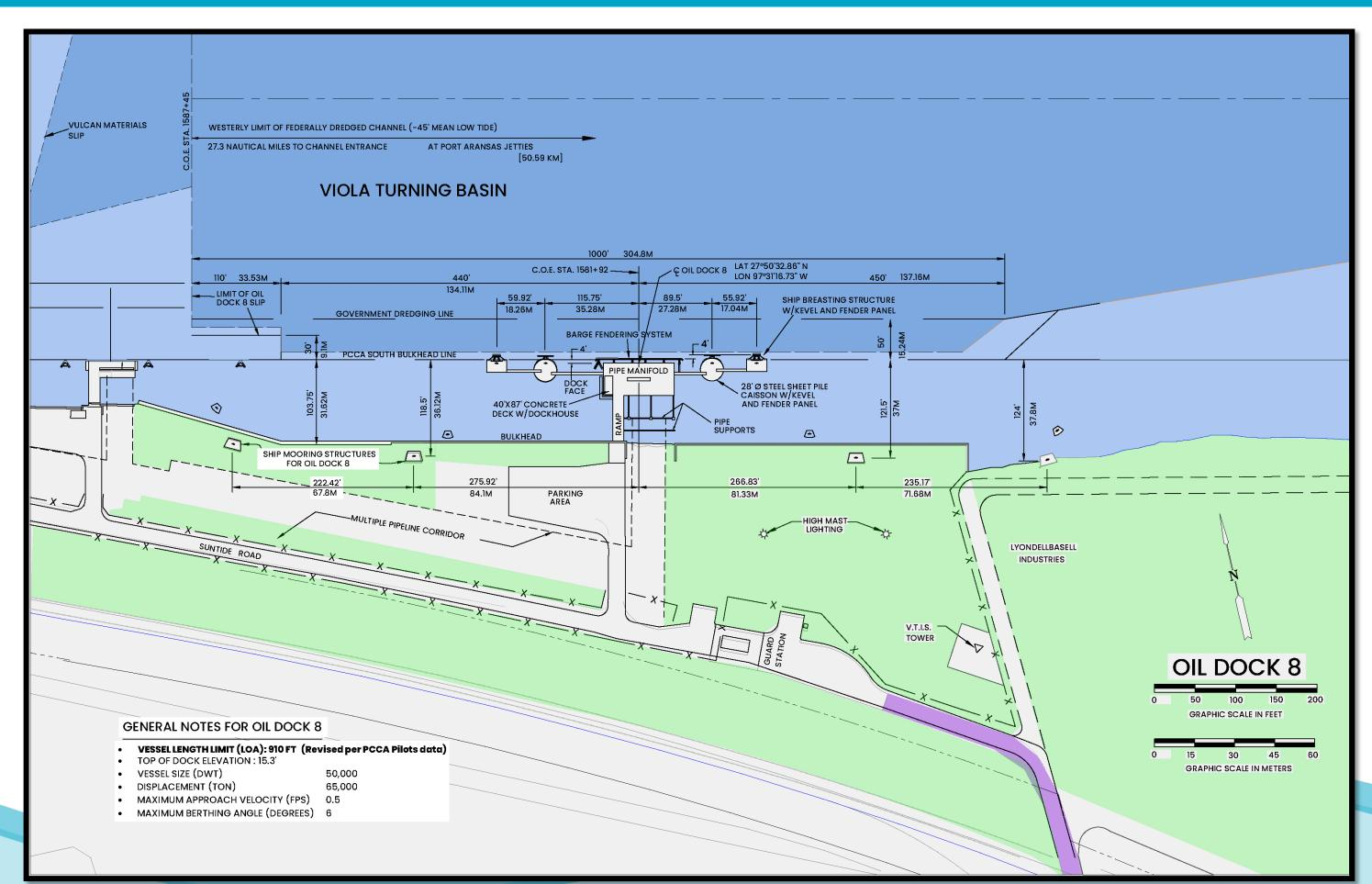


















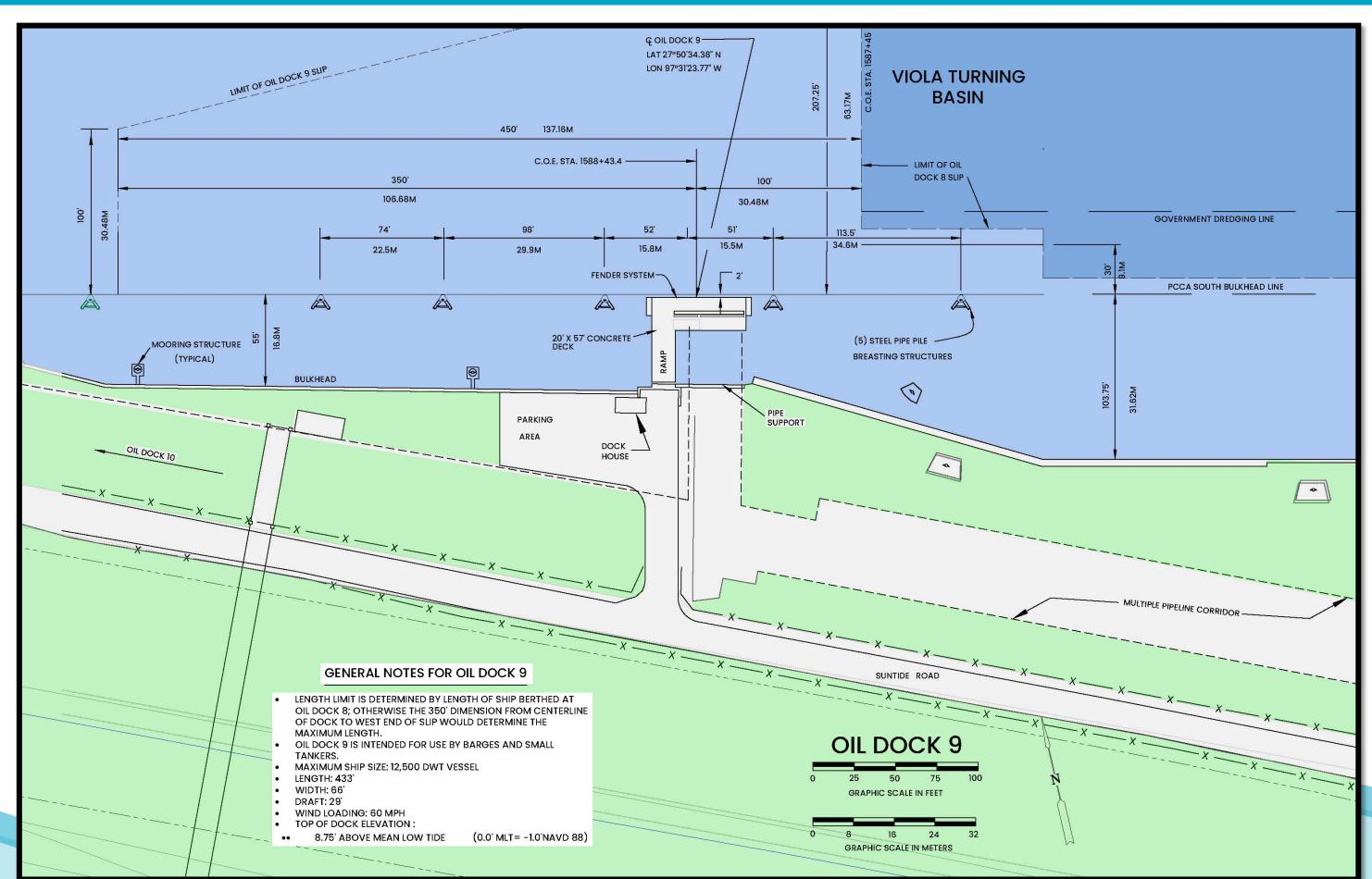




















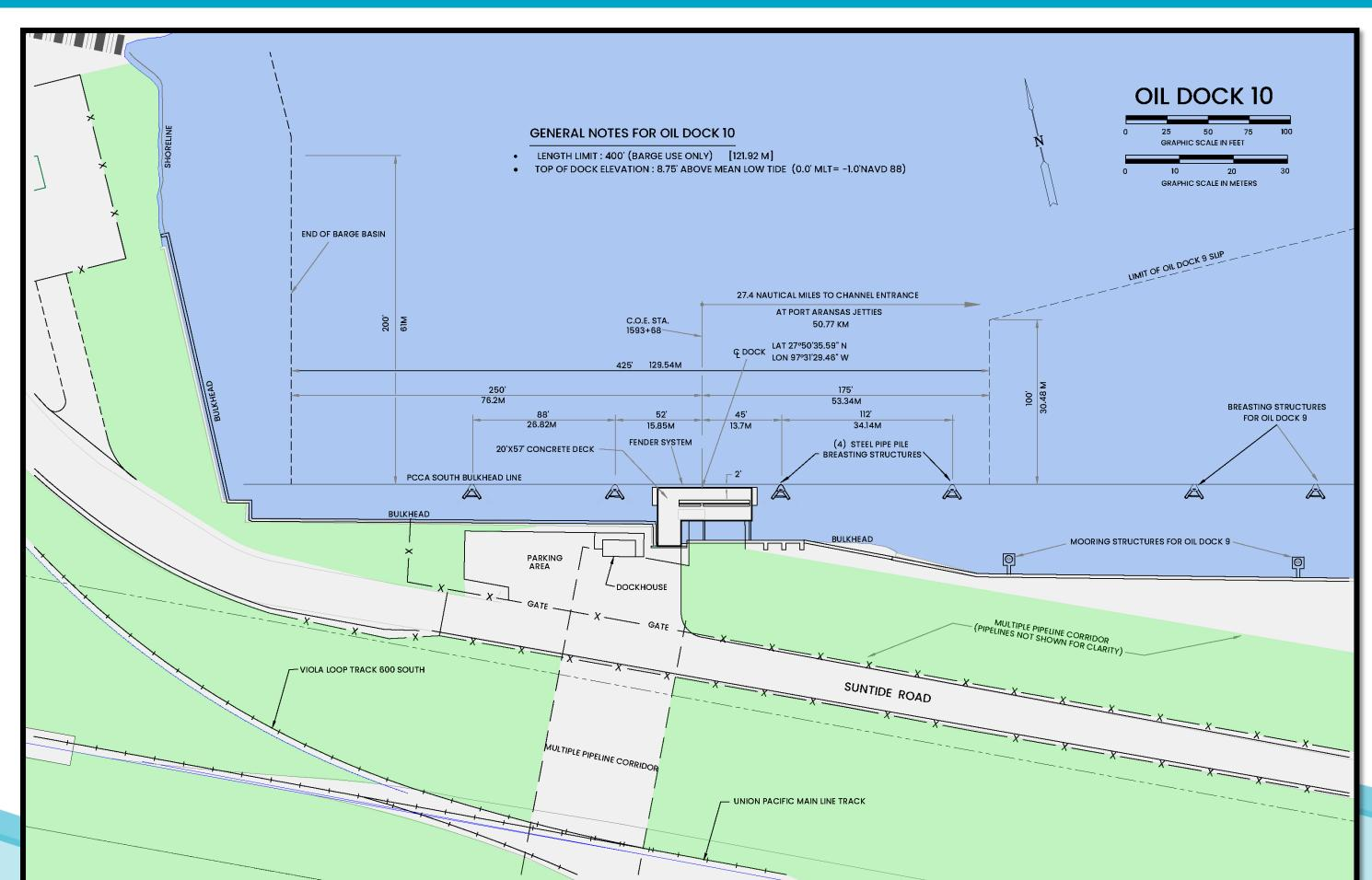























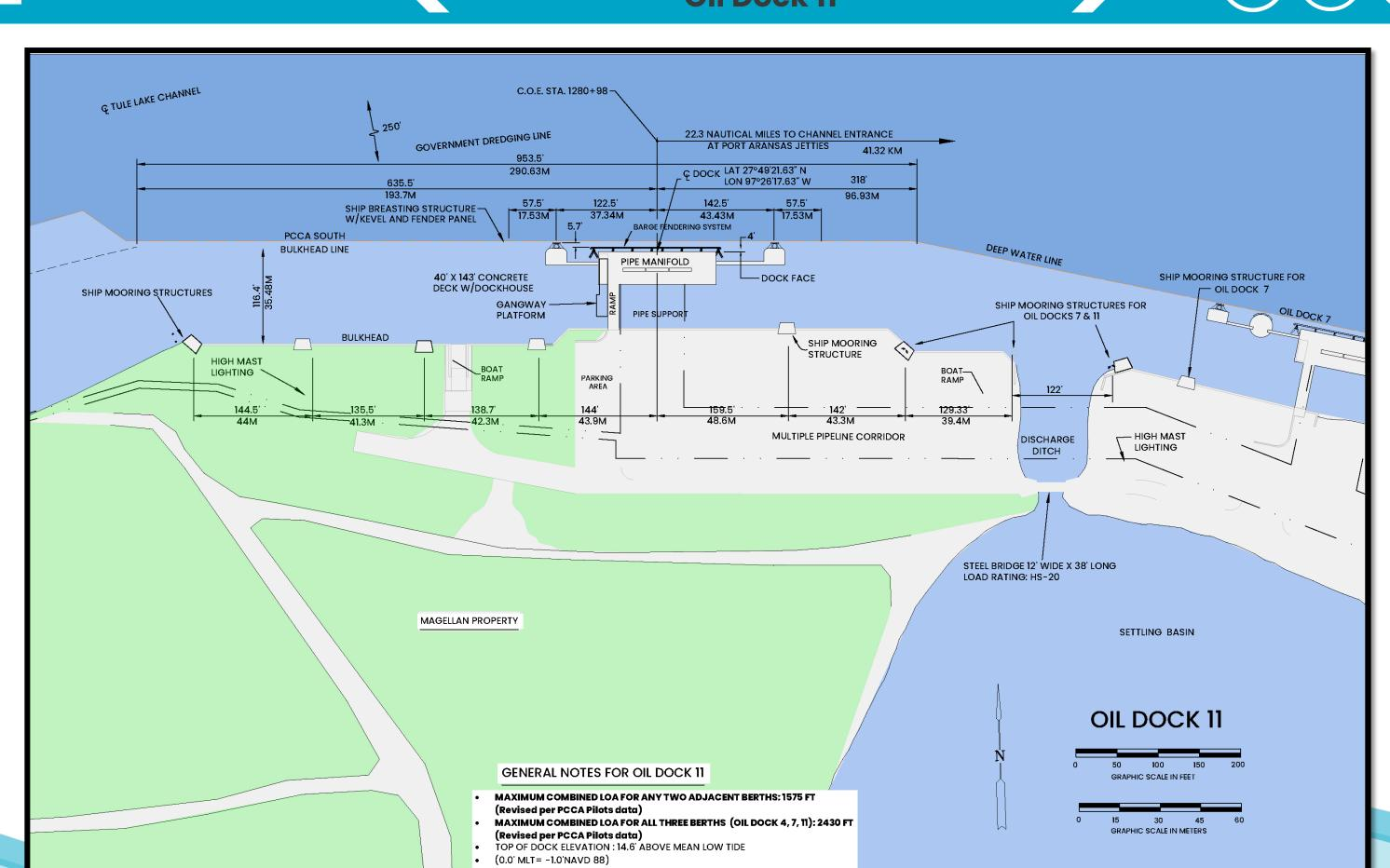























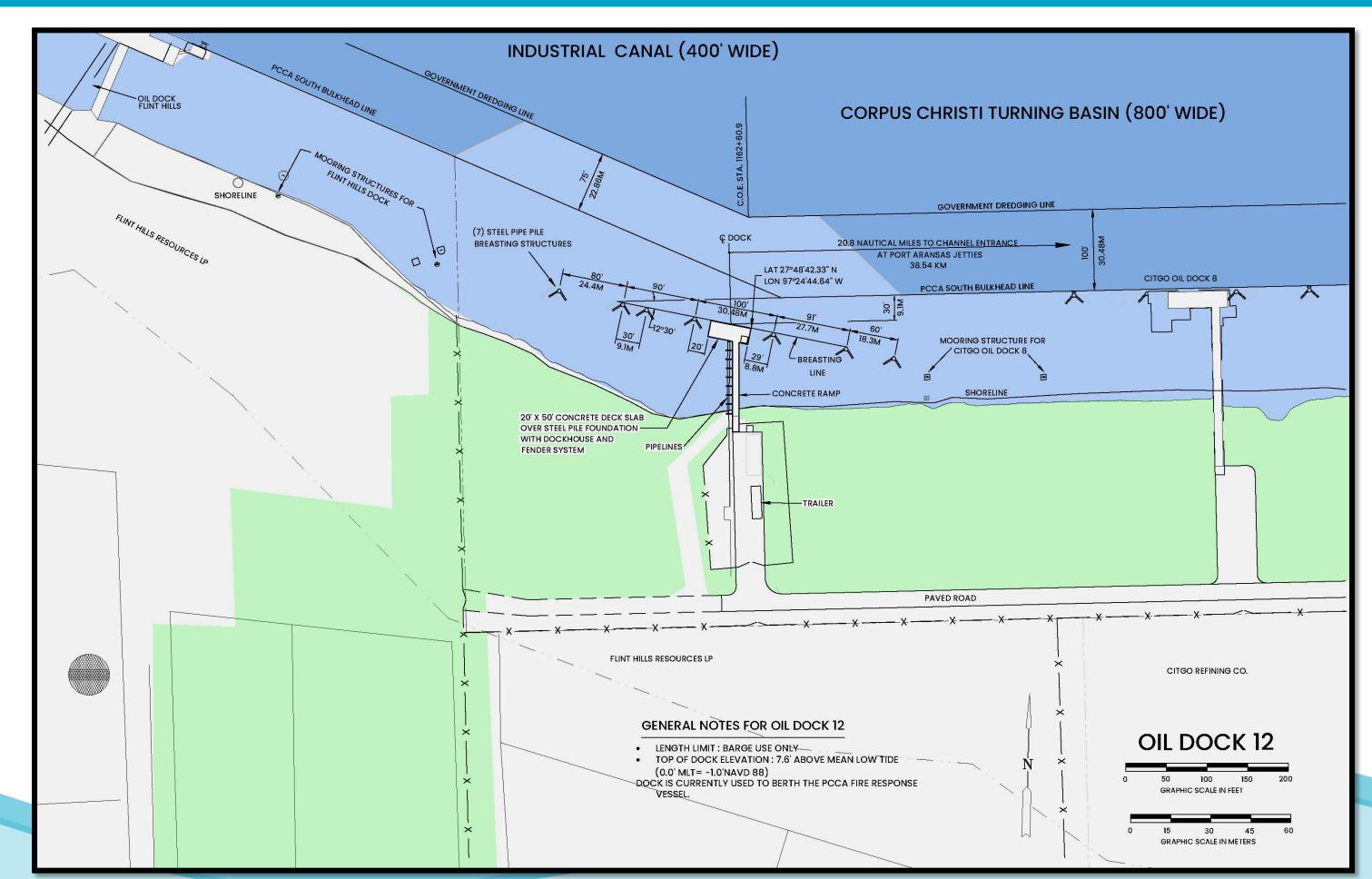




















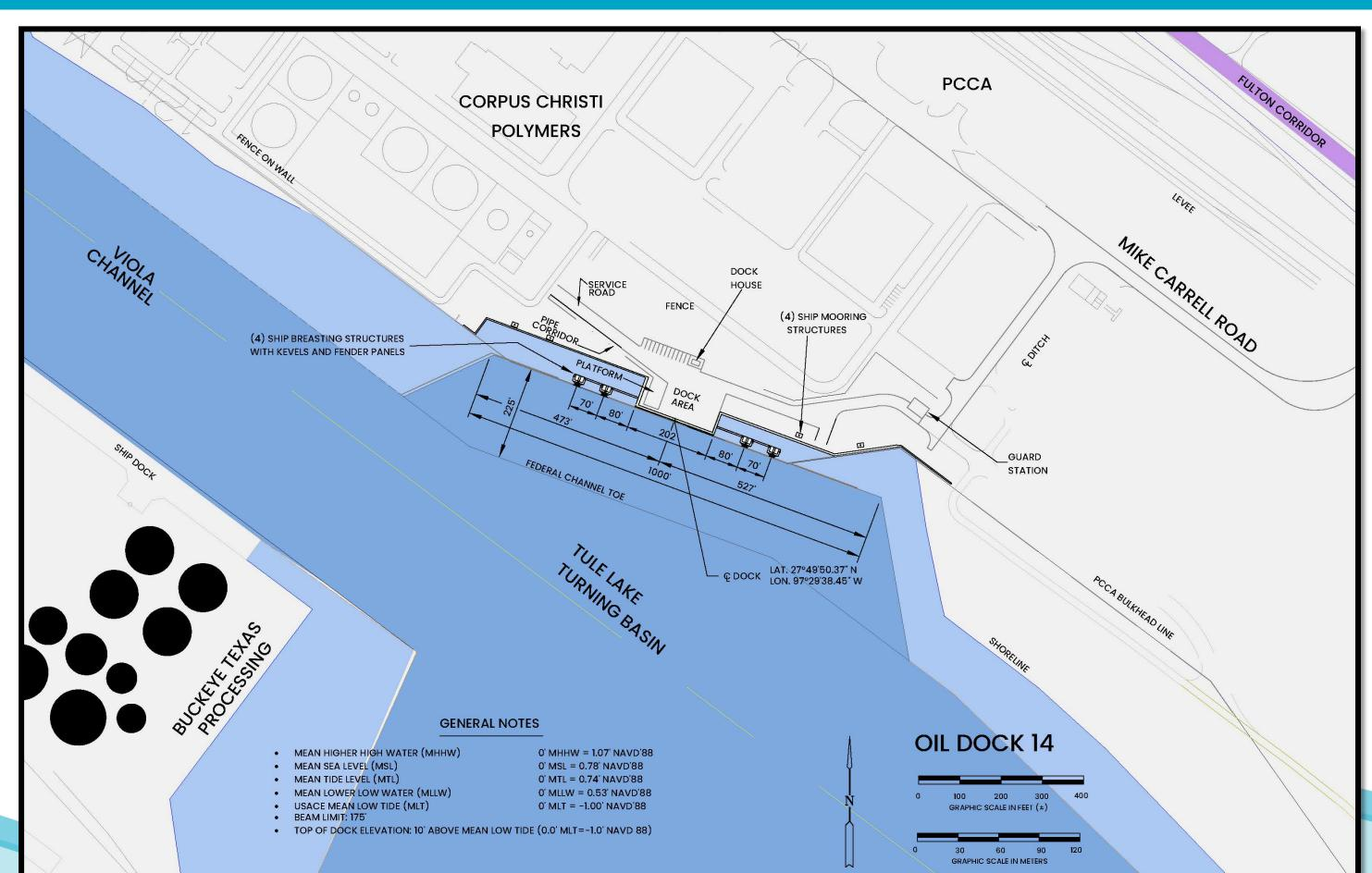
























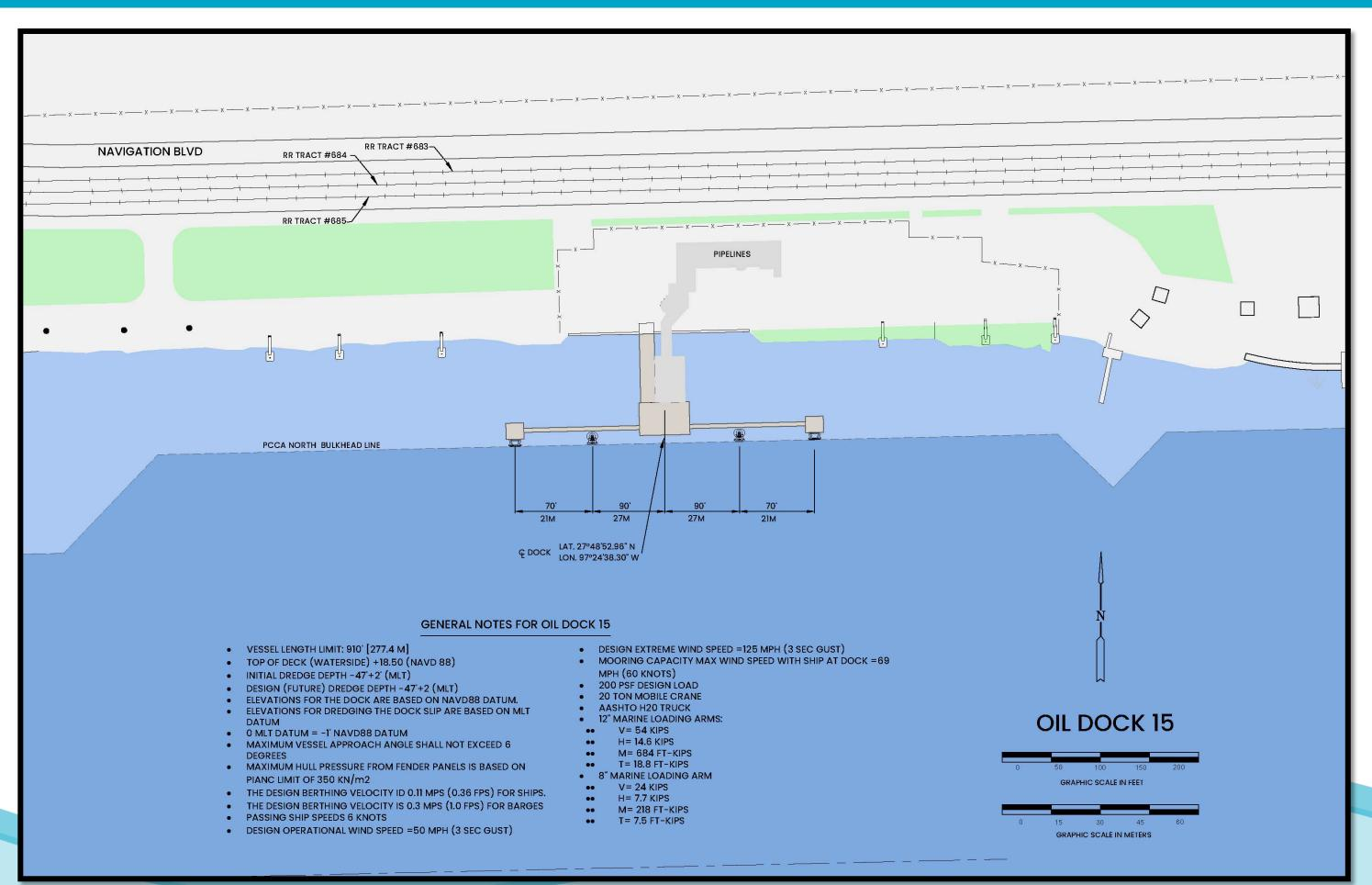






















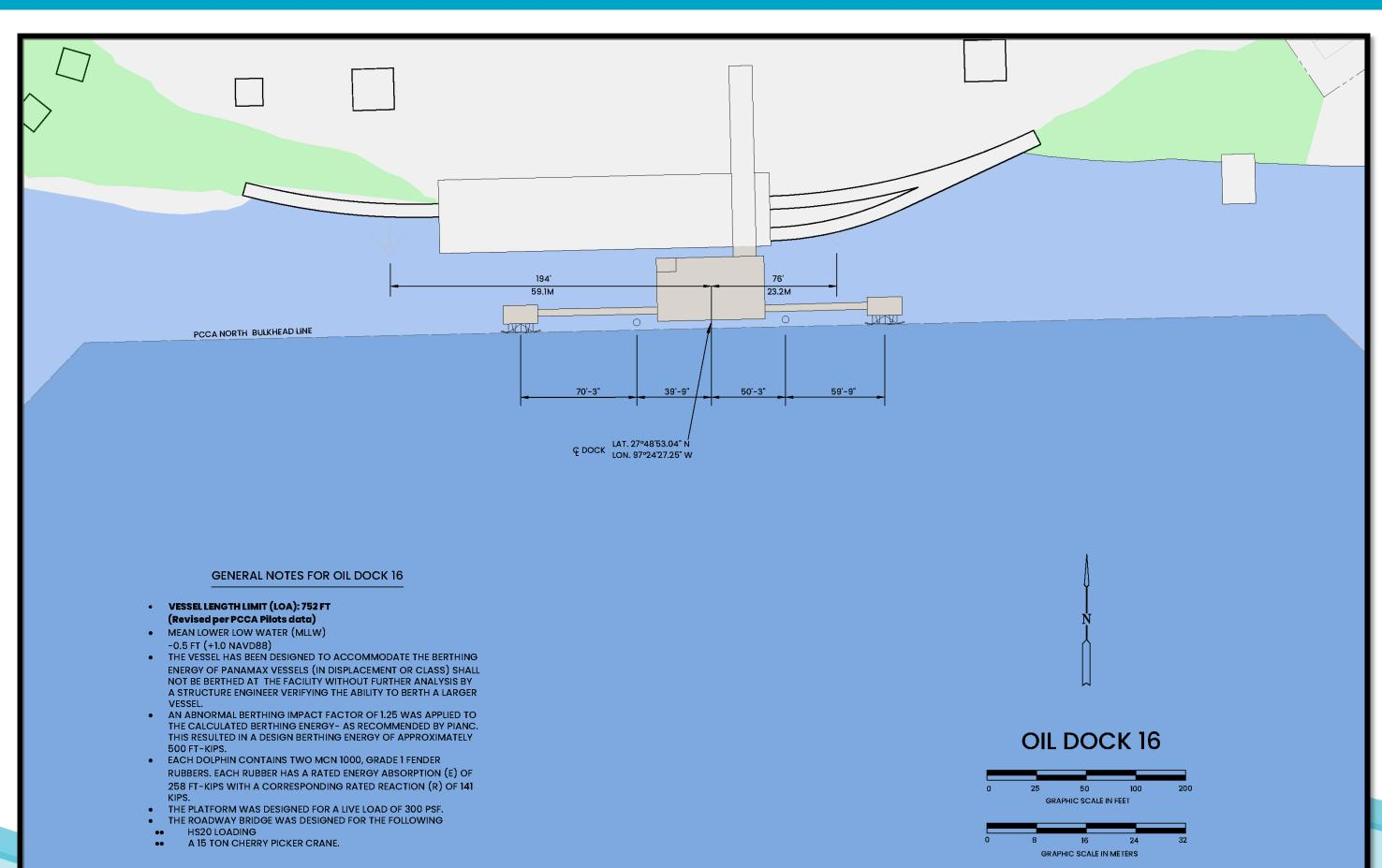




















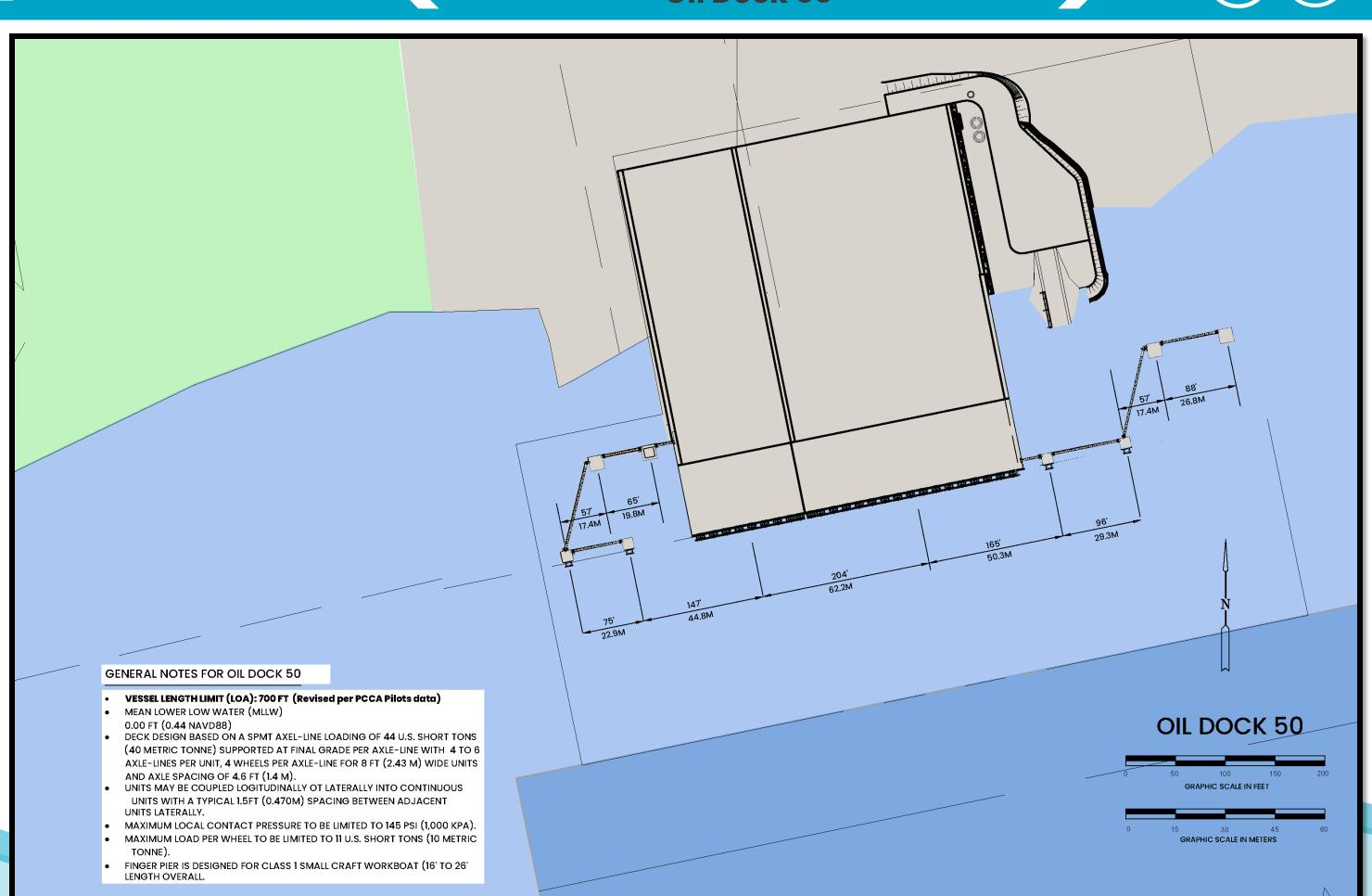















FACILITIES GUIDE RO/RO Ramp (Roll On/ Roll Off)













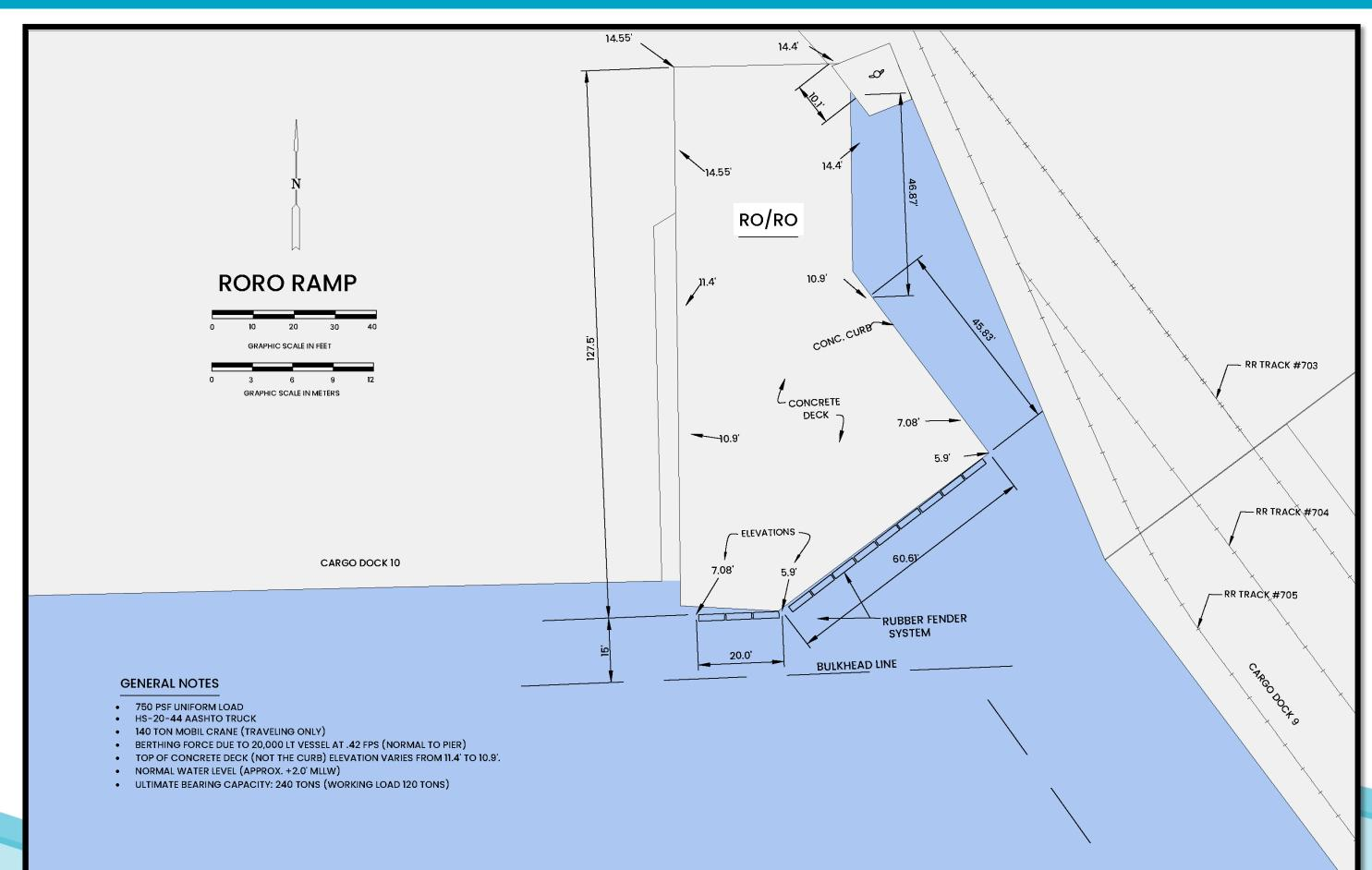


FACILITIES GUIDE RO/RO Ramp (Roll On/ Roll Off)









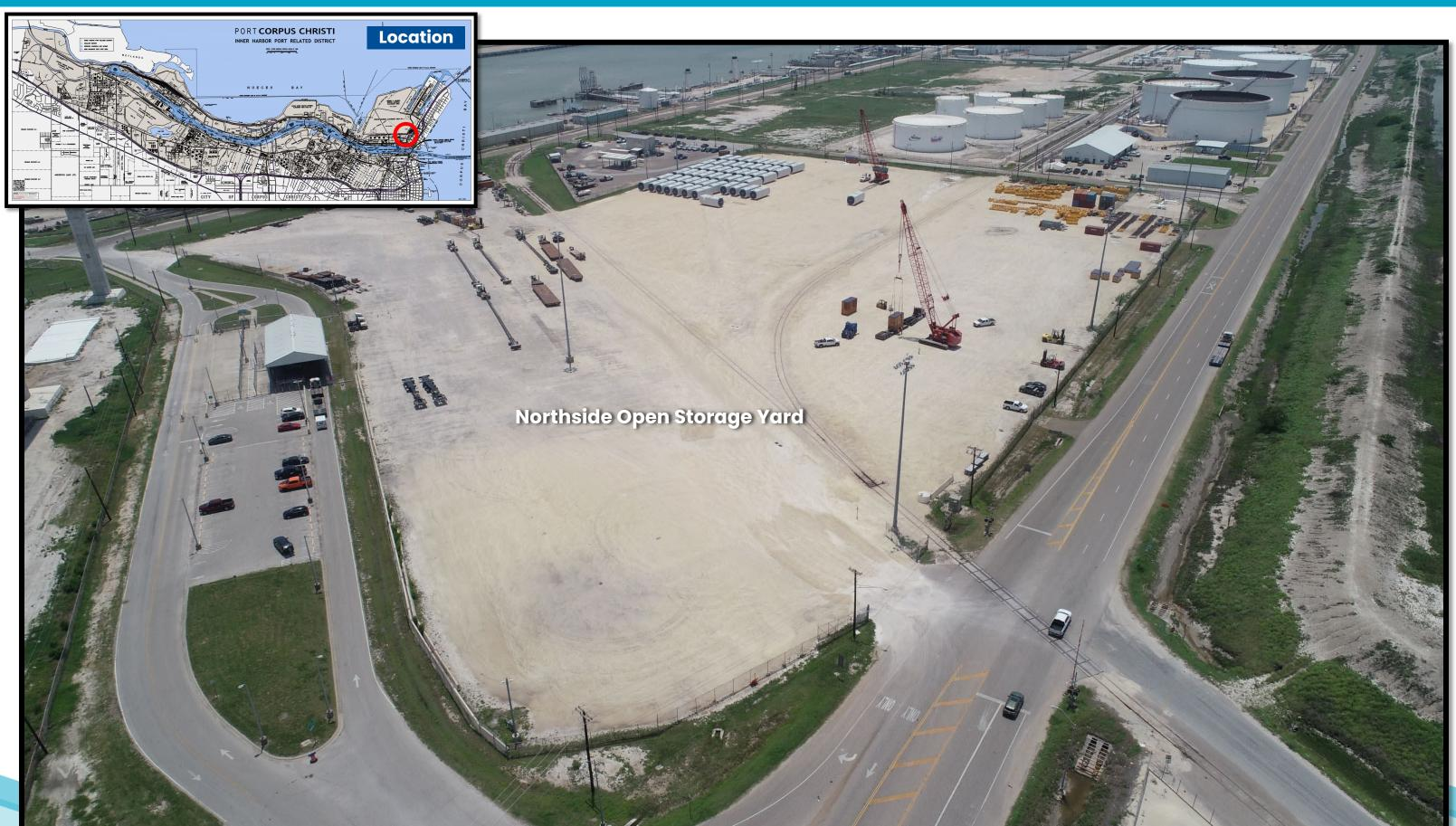


FACILITIES GUIDE Northside Open Storage Yard













FACILITIES GUIDE Northside Open Storage Yard














FACILITIES GUIDE North Bank Open Storage











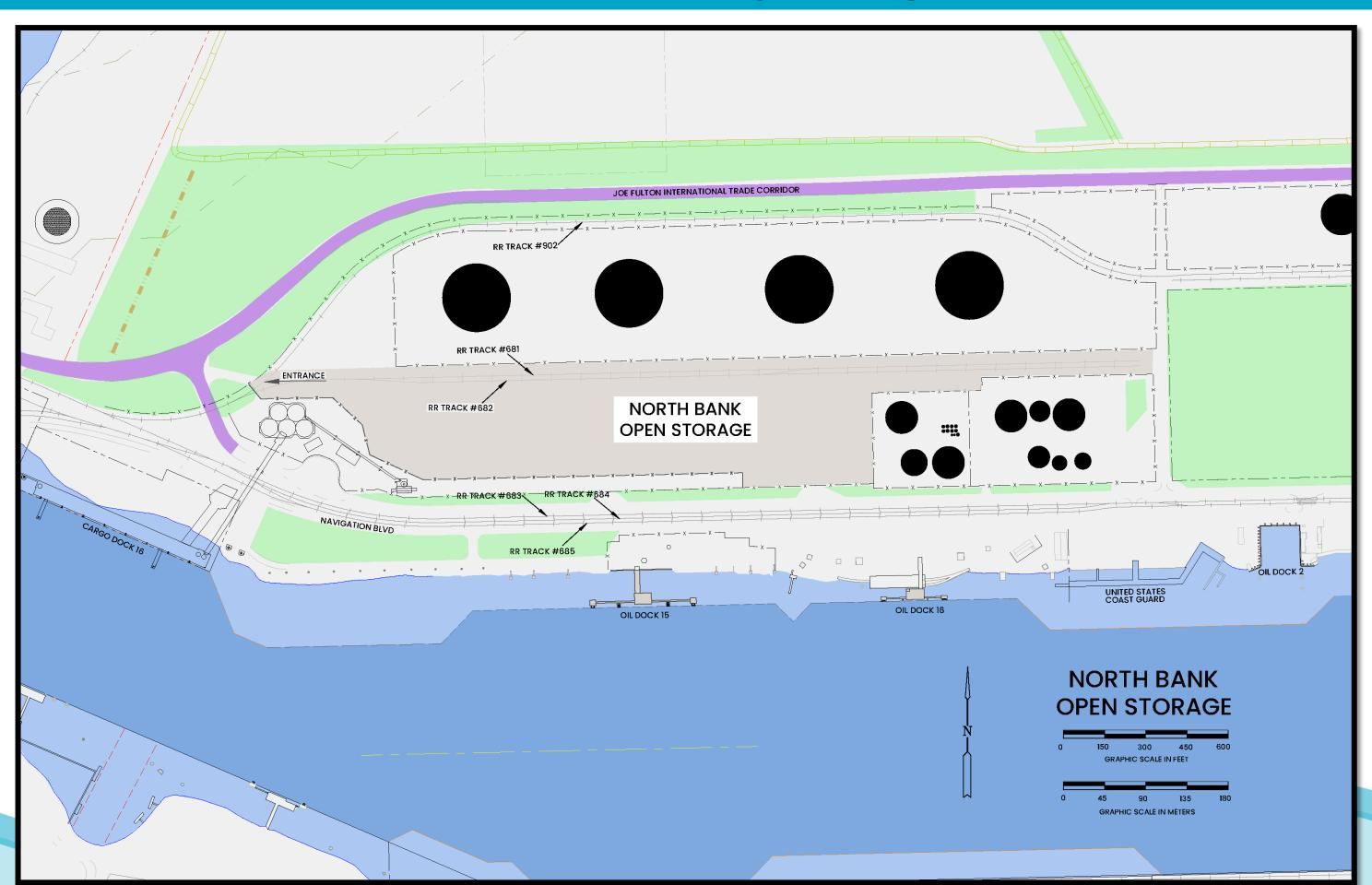


FACILITIES GUIDE North Bank Open Storage












FACILITIES GUIDE North Side Terminal











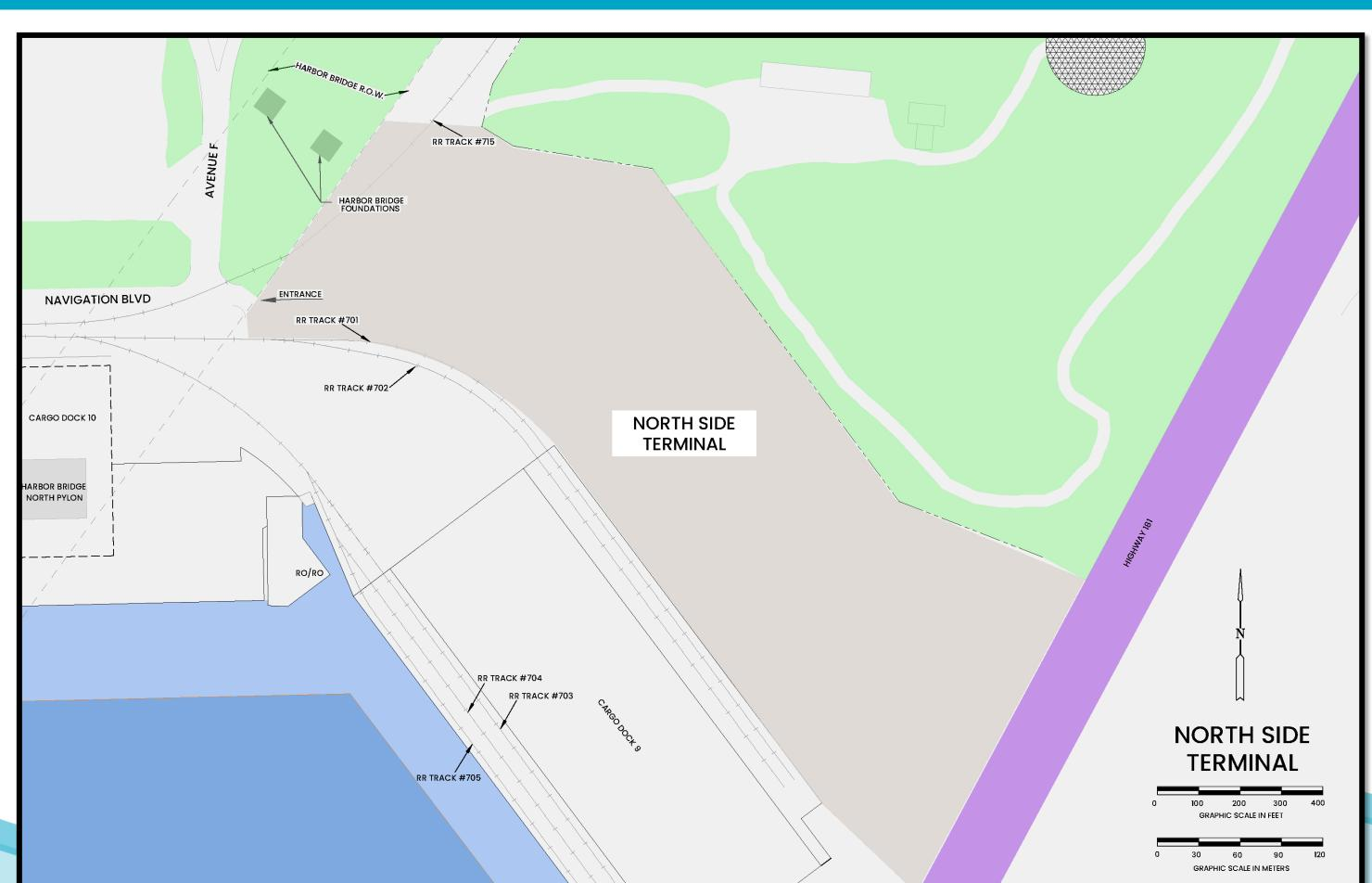


FACILITIES GUIDE North Side Terminal












FACILITIES GUIDE Permian Yard











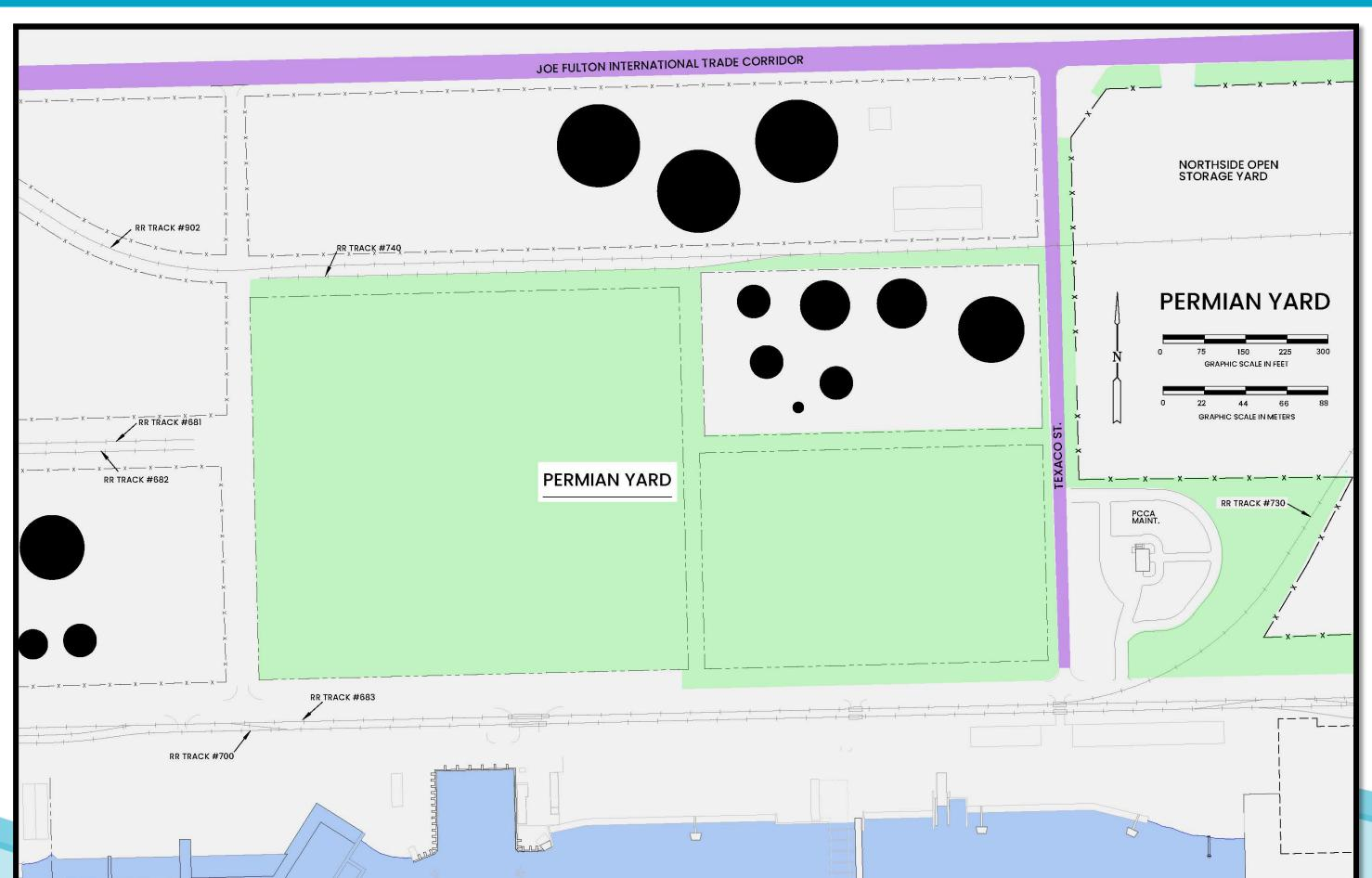


FACILITIES GUIDE Permian Yard












FACILITIES GUIDE Southside Cargo Terminal Yard















FACILITIES GUIDE Southside Cargo Terminal Yard









Bulk Dock 1 Richard L. Bowers









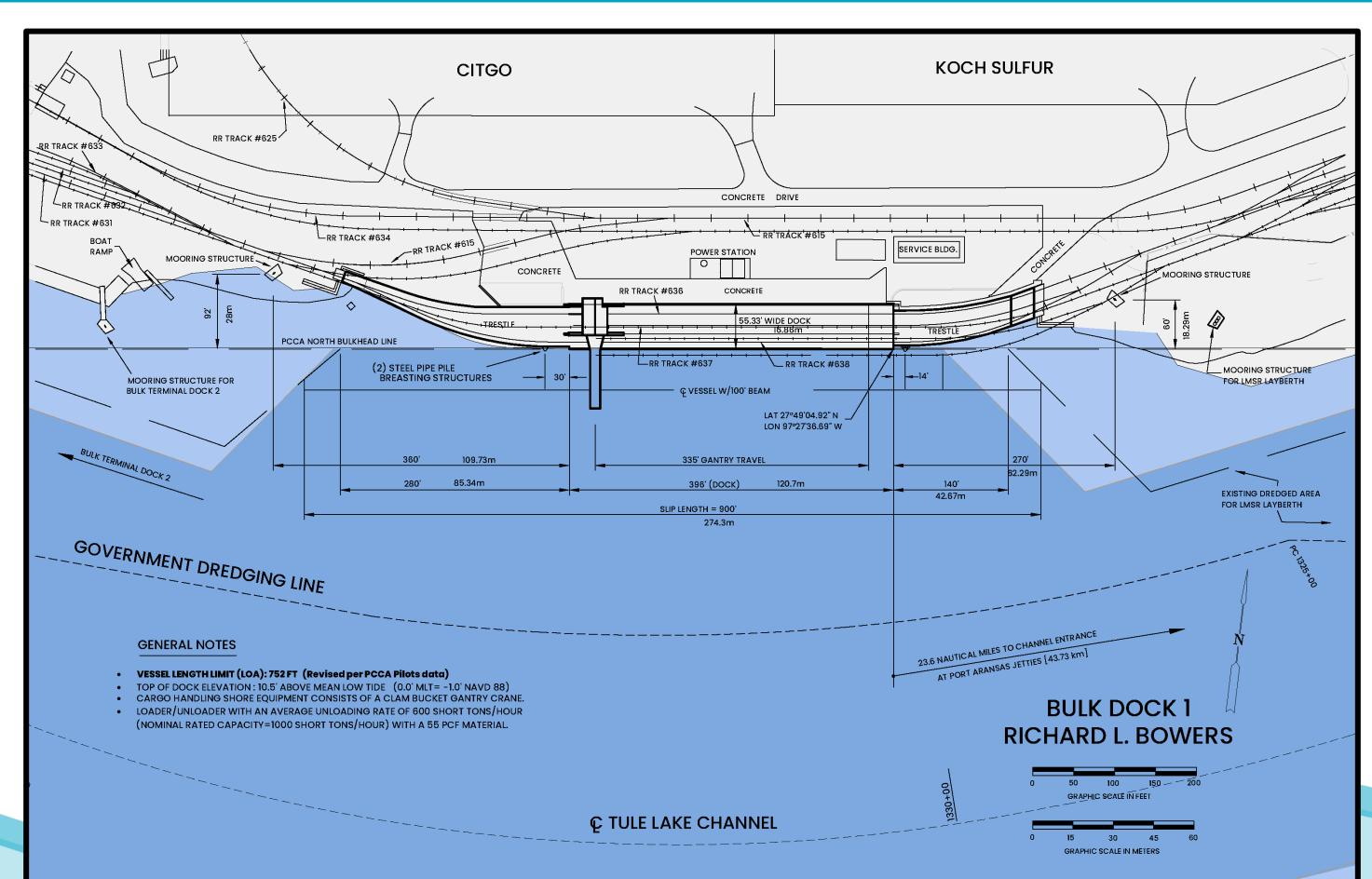




Bulk Dock 1 Richard L. Bowers









Hydrographic Surveys

FACILITIES GUIDE Bulk Dock 2









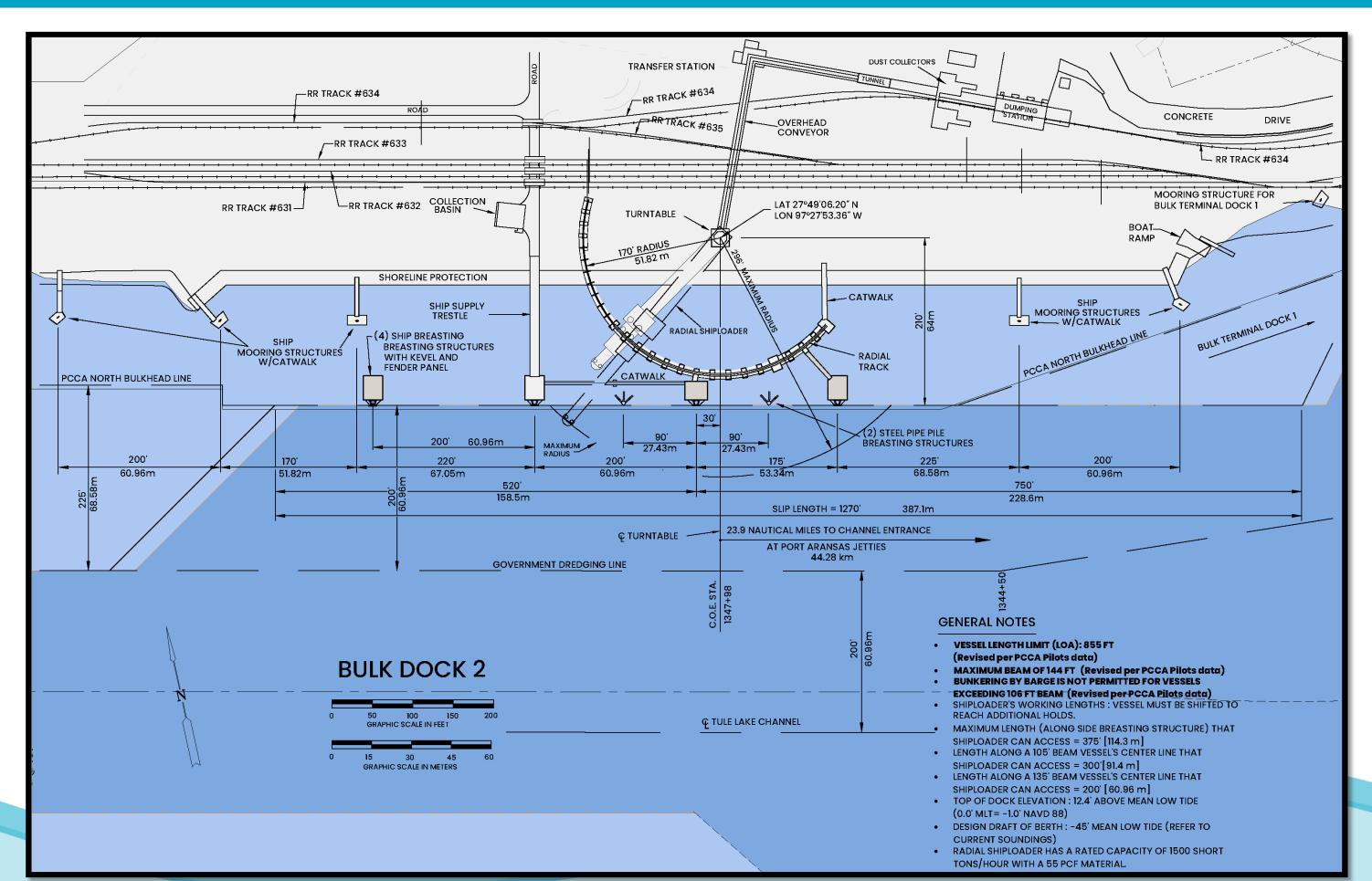


FACILITIES GUIDE Bulk Dock 2











FACILITIES GUIDE Bulk Dock 3 Liquid Handling Facility











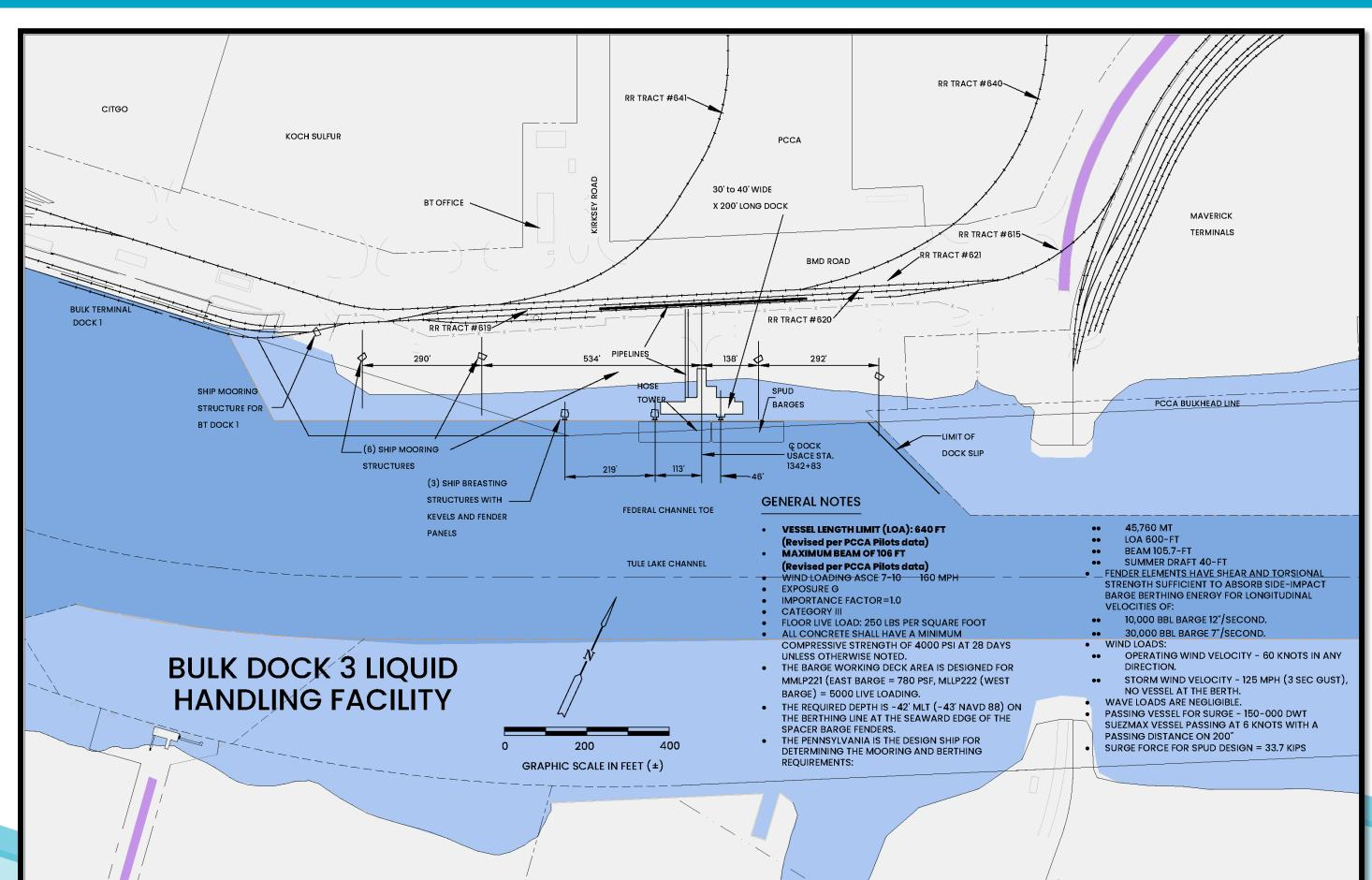


FACILITIES GUIDE Bulk Dock 3 Liquid Handling Facility











FACILITIES GUIDE Bulk Material Terminal









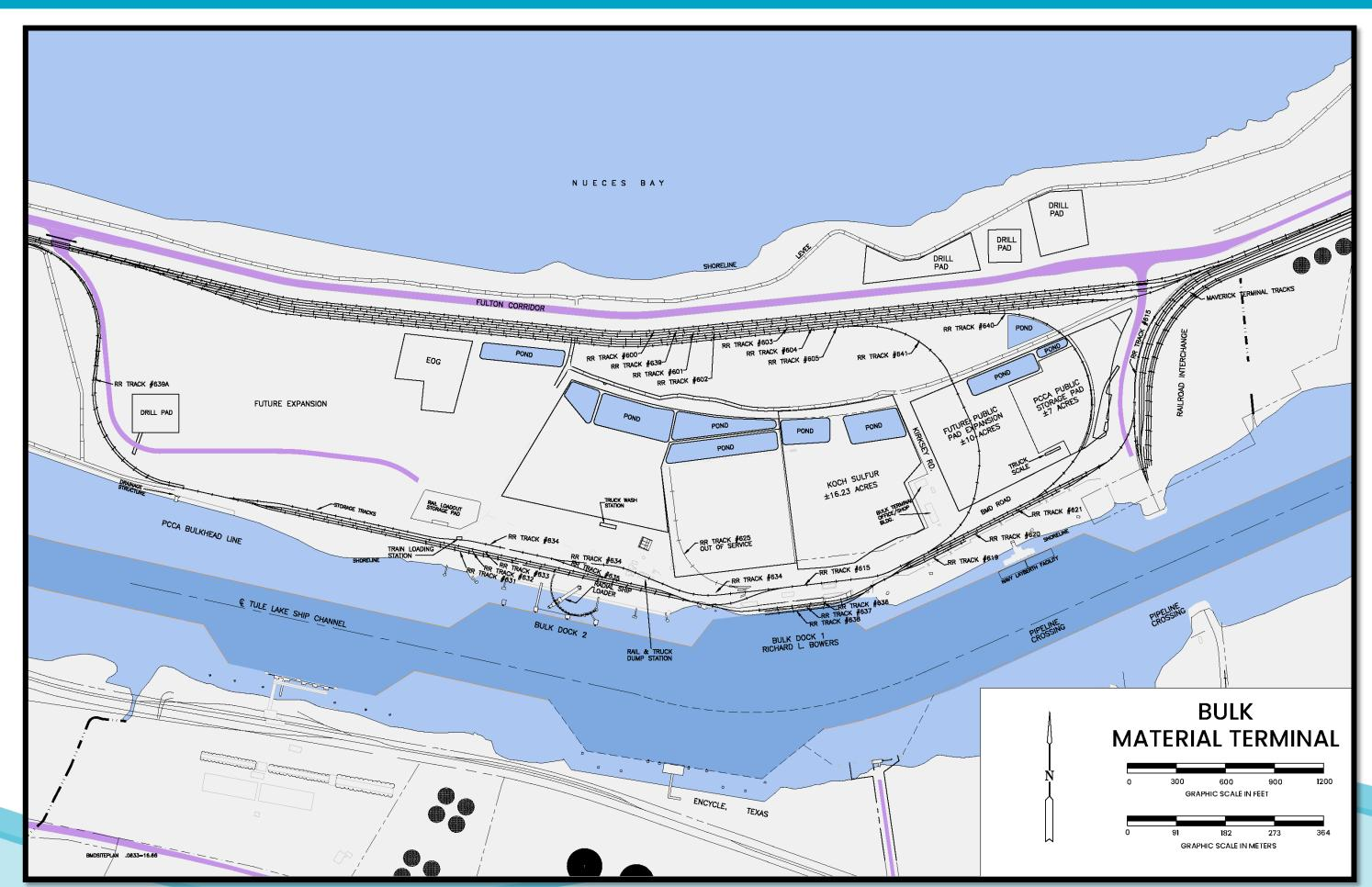




FACILITIES GUIDE Bulk Material Terminal







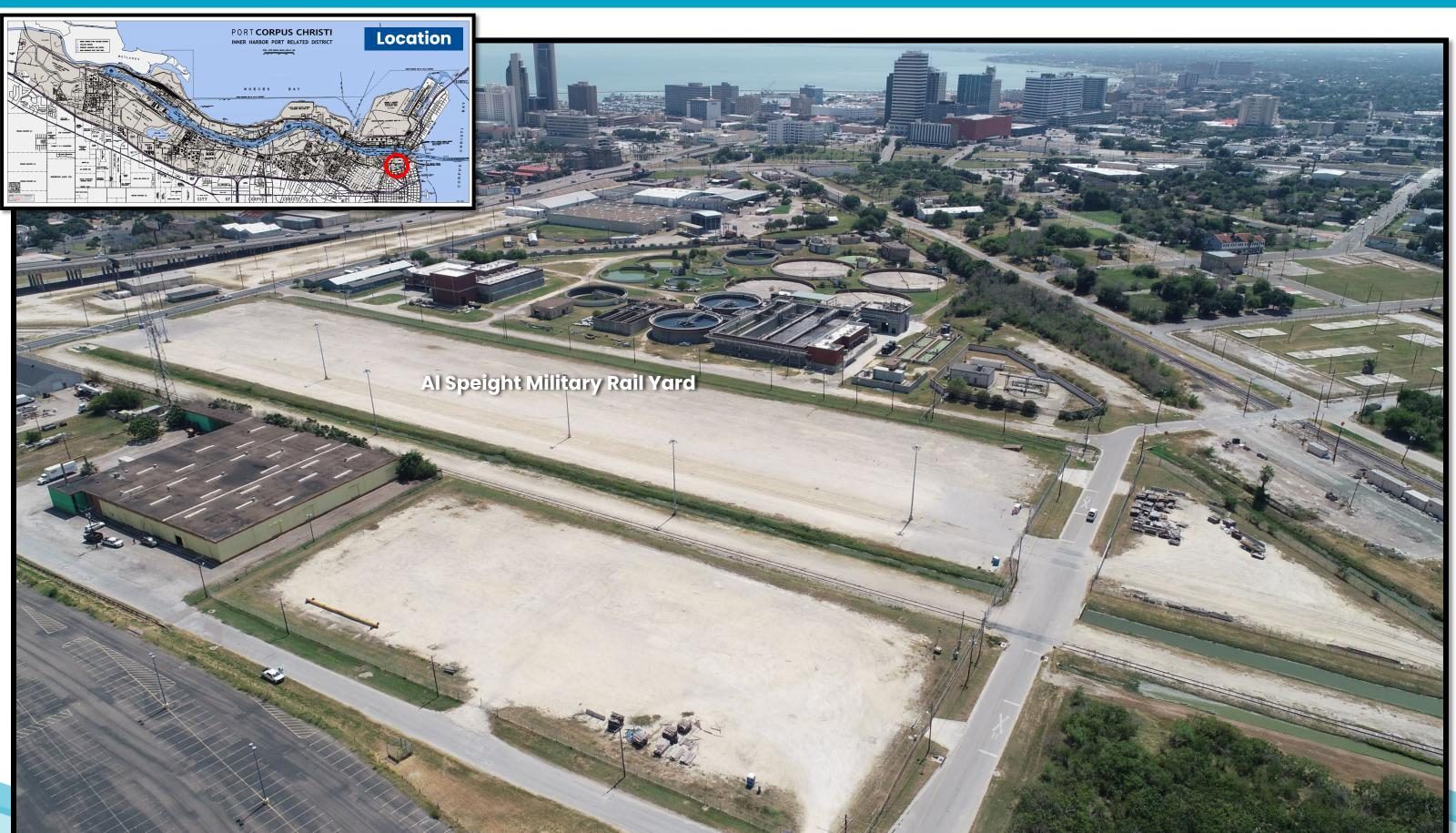


FACILITIES GUIDE Al Speight Military Rail Yard









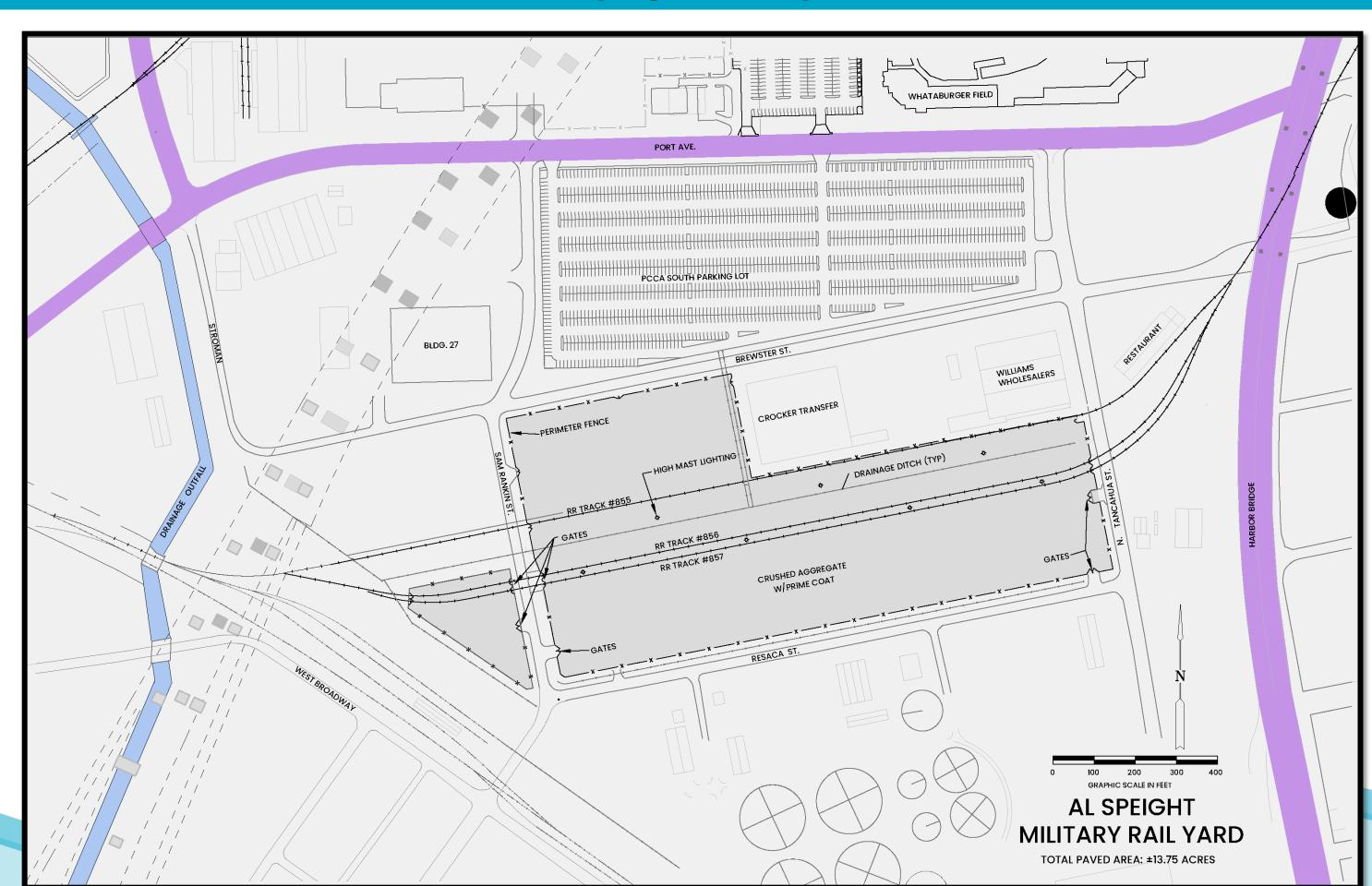


FACILITIES GUIDE Al Speight Military Rail Yard












FACILITIES GUIDE Solomon P. Ortiz Center















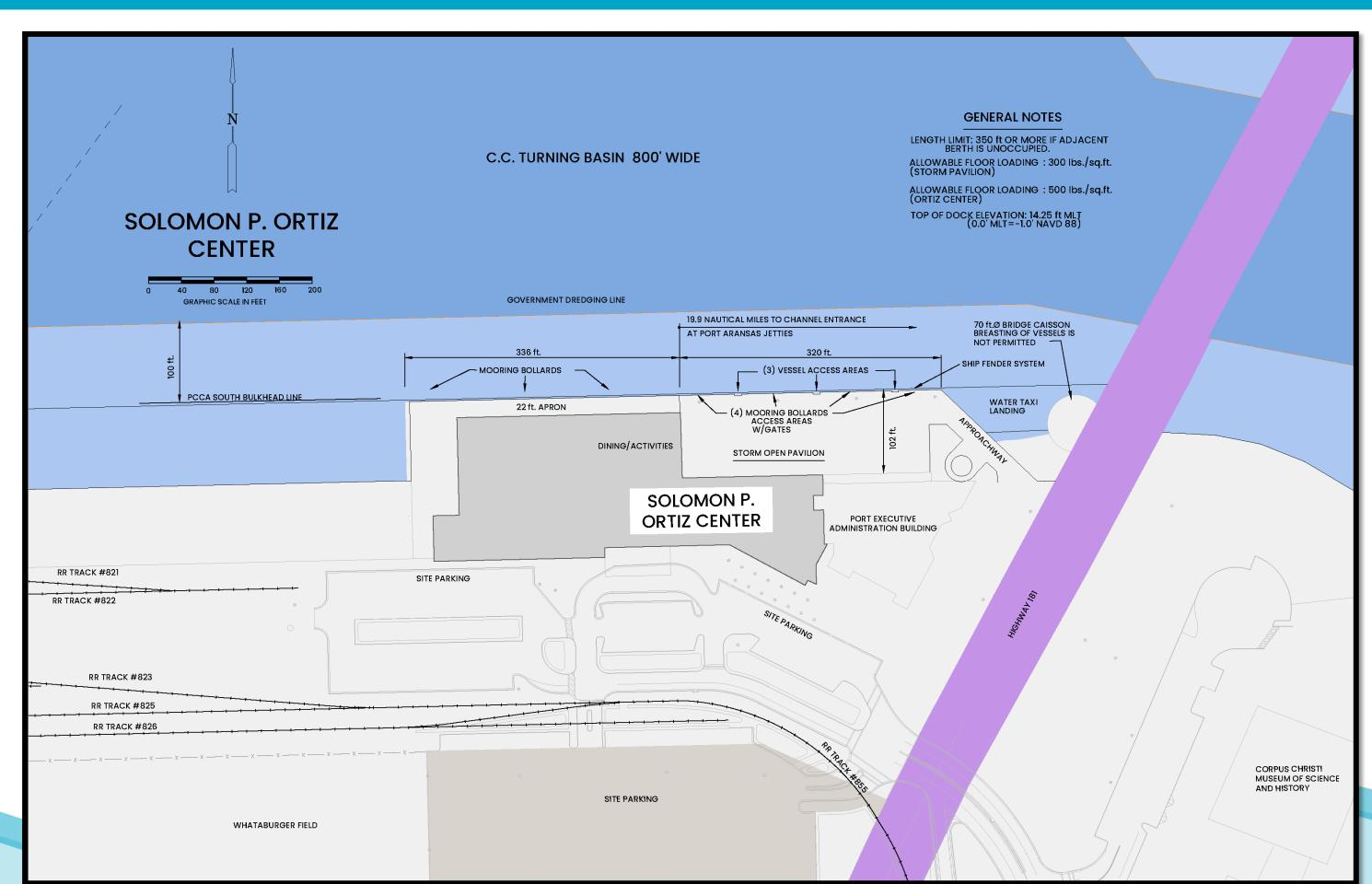
FACILITIES GUIDE Solomon P. Ortiz Center














FACILITIES GUIDE Public Grain Elevator Dock













FACILITIES GUIDE Gulf Compress














FACILITIES GUIDE Dave Throop Maintenance Facility














FACILITIES GUIDE Nueces River Rail Yard














FACILITIES GUIDE Rincon (East Storage)











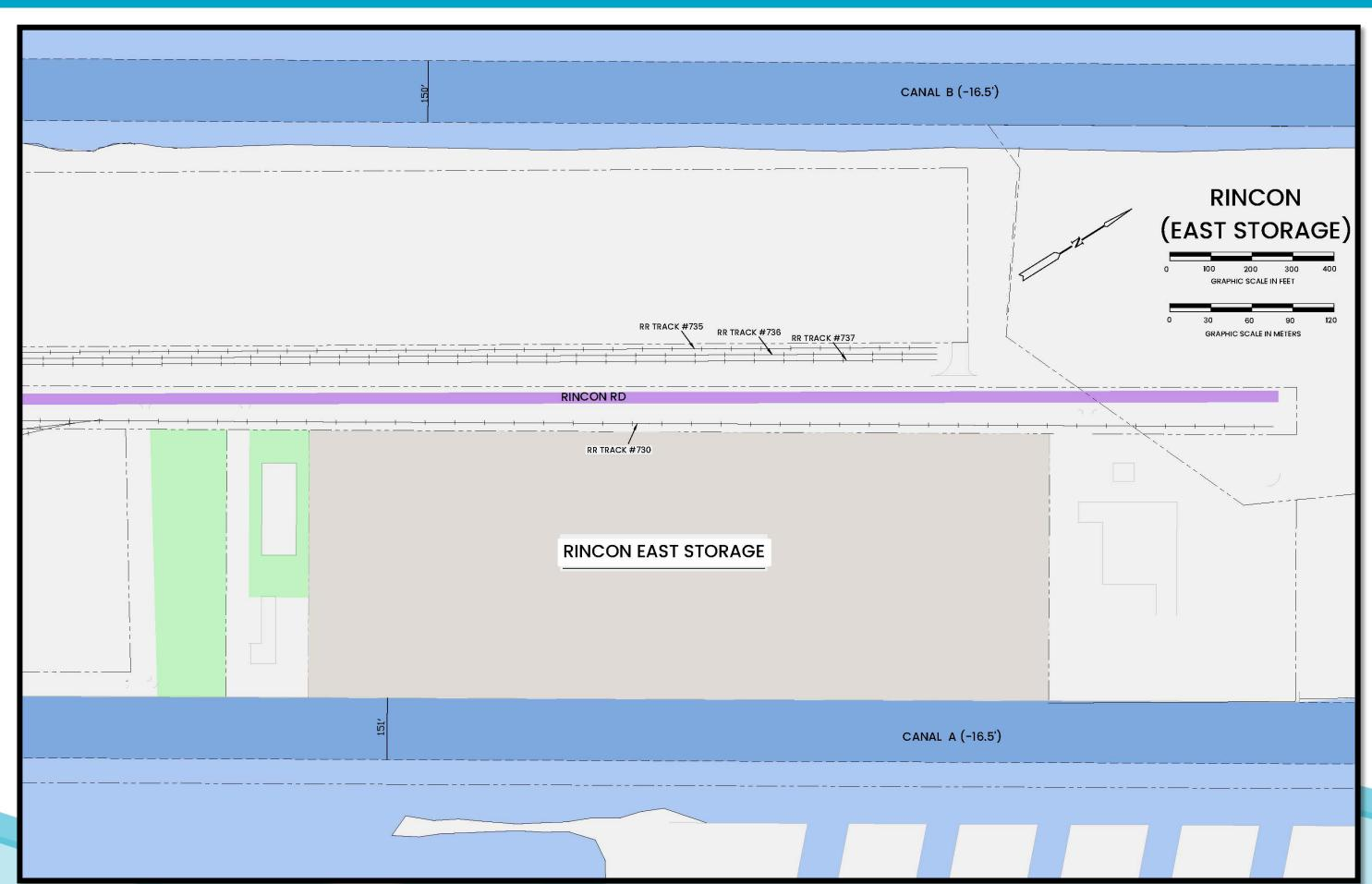




FACILITIES GUIDE Rincon (East Storage)










FACILITIES GUIDE Rincon (West Storage)







FACILITIES GUIDE Rincon (West Storage)











FACILITIES GUIDE Rincon (Superior Weighting)







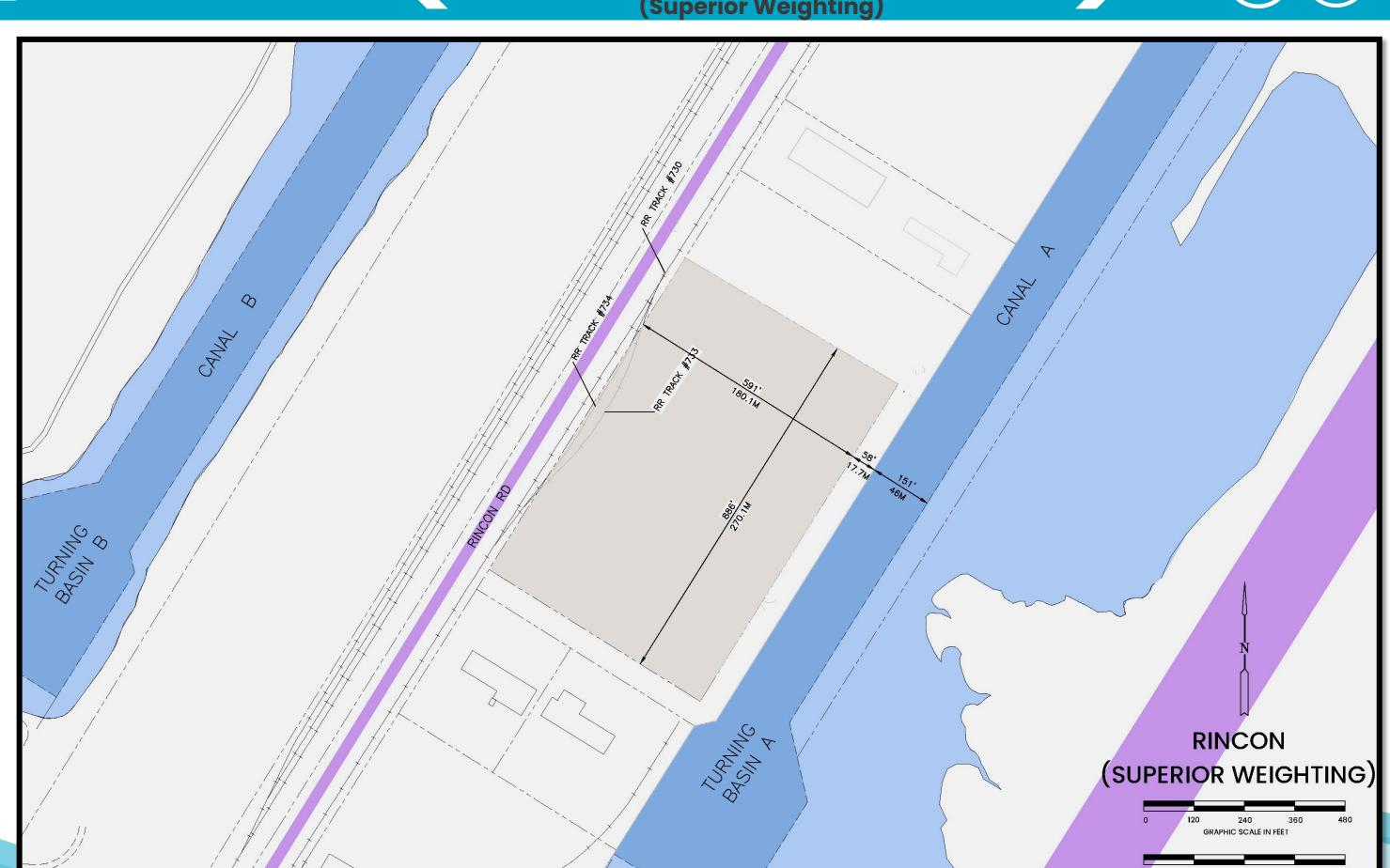


FACILITIES GUIDE Rincon (Superior Weighting)





GRAPHIC SCALE IN METERS



PORT**CORPUS CHRISTI**®


FACILITIES GUIDE

Rincon (Formerly Texas State Aquarium Annex)







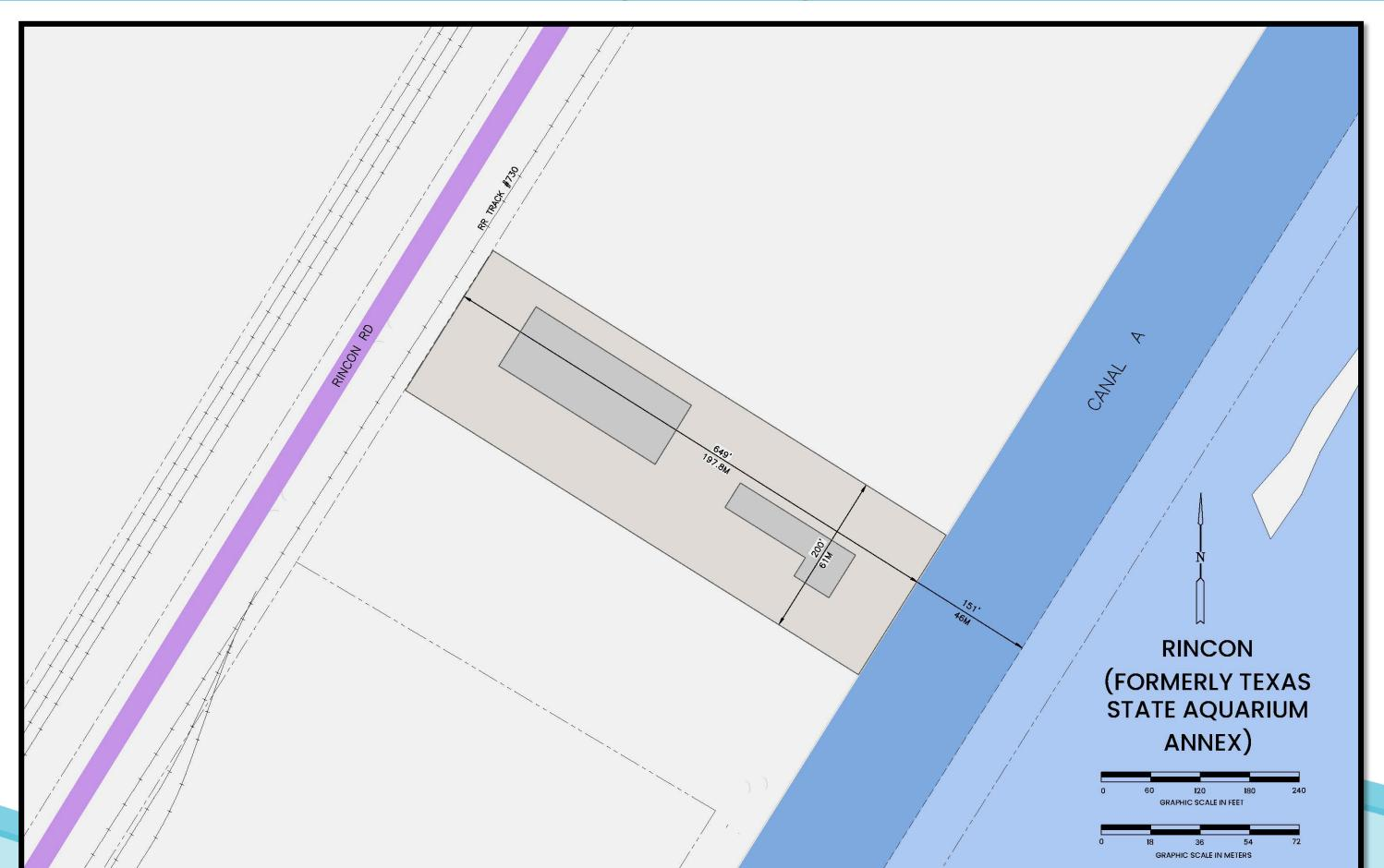


Rincon (Formerly Texas State Aquarium Annex)











Cimbar Performance Minerals Rincon (Formerly TOR Minerals)









Cimbar Performance Minerals Rincon (Formerly TOR Minerals)












FACILITIES GUIDE Rincon Canal A











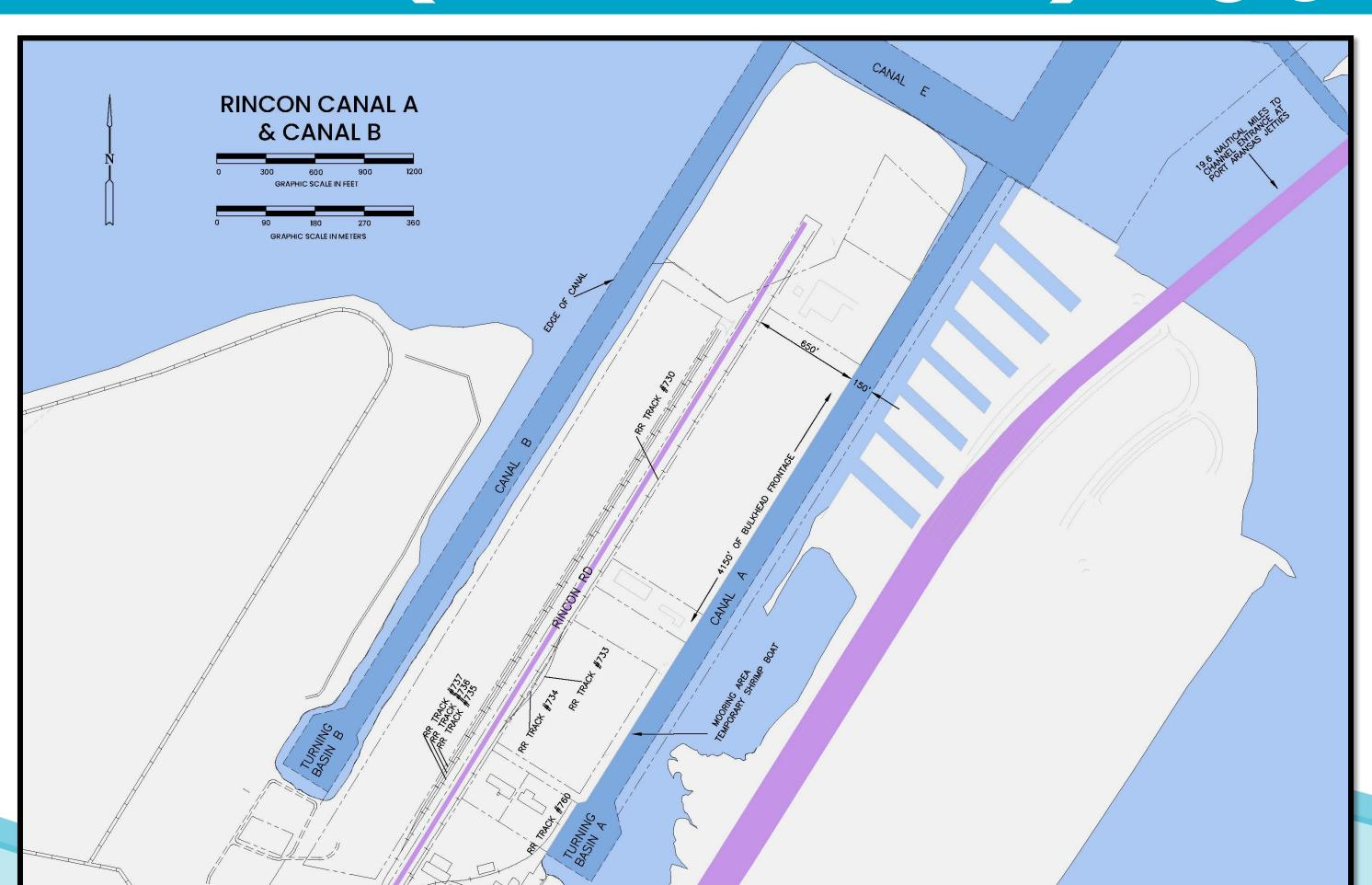
FACILITIES GUIDE Rincon Canal A













FACILITIES GUIDE Rincon Canal B



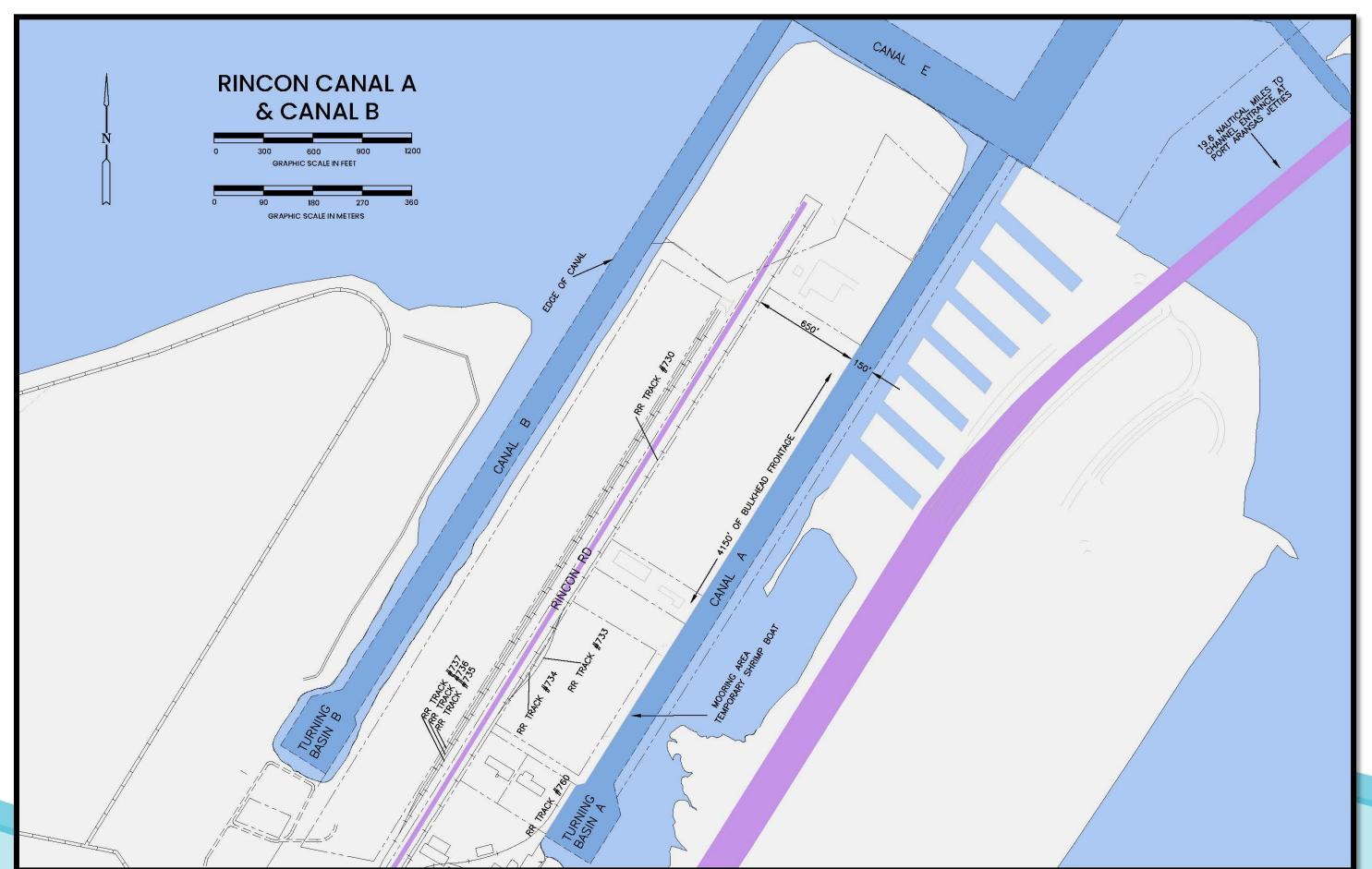















FACILITIES GUIDE West Barge Mooring Area














FACILITIES GUIDE Whataburger Field and Parking











FACILITIES GUIDE Jewell Fulton Canal












FACILITIES GUIDE Cheniere Storage Yard














FACILITIES GUIDE La Quinta Storage Yard













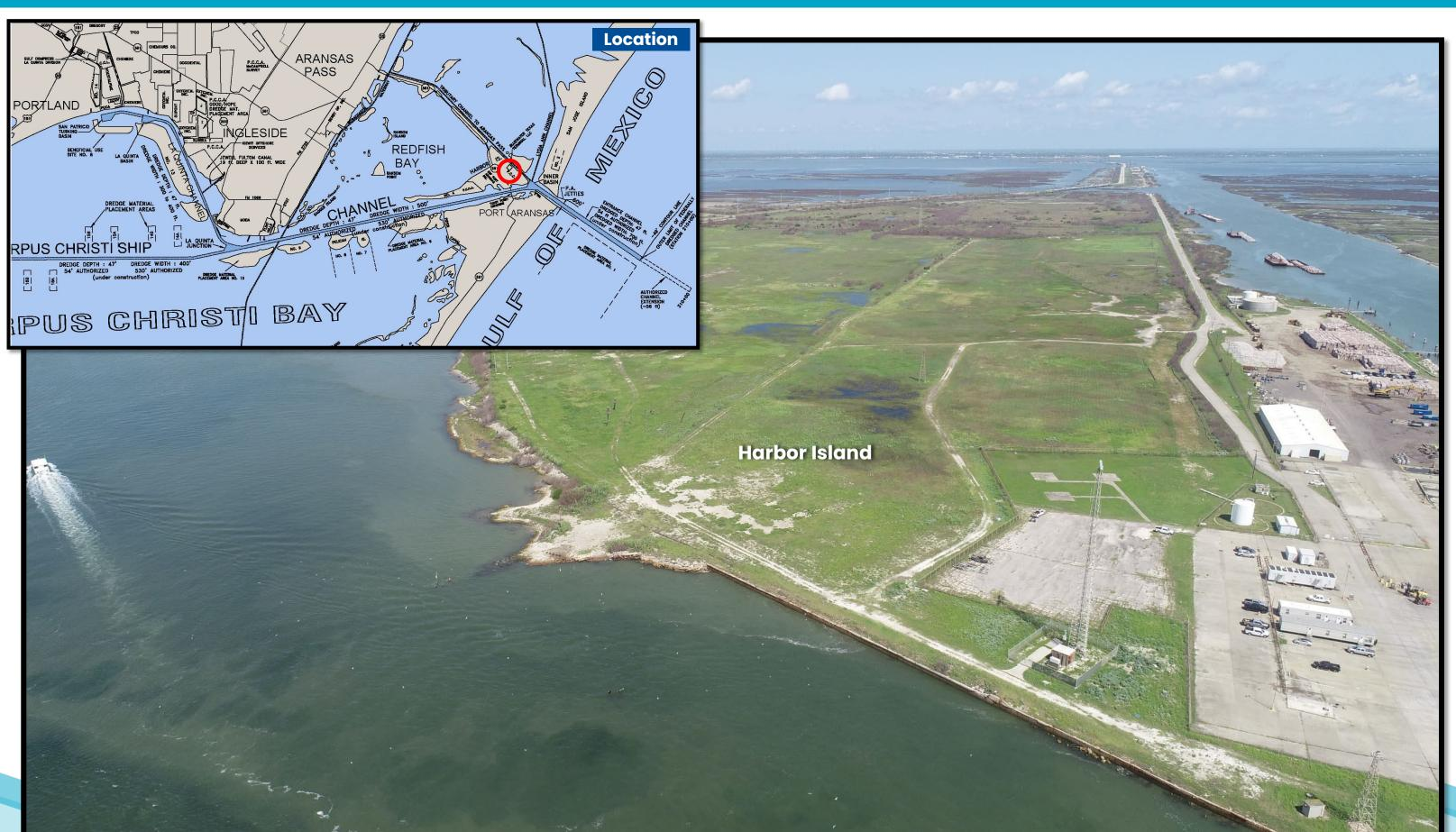
FACILITIES GUIDE Harbor Island













INDEX ALPHABETICAL



A

Al Speight

Military Rail Yard

B

Bulk Dock 1 Richard L. Bowers

Bulk Dock 2

Bulk Dock 3
Liquid Handling Facility

Bulk Material Terminal C Cargo Dock 8

Cargo Dock 9

Cargo Dock 10

Cargo Dock 14

Cargo Dock 15

Cargo Dock 16

CC Ship Channel Map

Cheniere Storage Yard

<u>Cimbar Performance</u> <u>Minerals Rincon</u> <u>(Formerly TOR Minerals)</u>

D

<u>Dave Throop</u> Maintenance Facility G

General Information

Gulf Compress

H

Harbor Bridge Harbor Island

NAME OF TAXABLE AS

Inner Harbor Map

J

Jewell Fulton Canal

La Quinta Storage Yard

N

North Bank Open Storage

North Open Storage

North Side Terminal

Nueces River Rail Yard 0

Oil Dock 1

Oil Dock 2

Oil Dock 3

Oil Dock 4

Oil Dock 5

Oil Dock 6

Oil Dock 7

Oil Dock 8

Oil Dock 9

Oil Dock 10

Oil Dock 11

Oil Dock 12

Oil Dock 14

Oil Dock 15

Oil Dock 16

Oil Dock 50

Outer Harbor Map

Р

Permian Yard

<u>Port Executive</u> <u>Administration Building</u>

> Public Grain Elevator Dock

> > BI

Rincon Canal A

Rincon Canal B

Rincon (East Storage)

Rincon (Superior Weighting)

Rincon (Formerly Texas State Aquarium Annex)

Rincon (West Storage)

RO/RO Ramp

S

Solomon P. Ortiz Center

Southside Cargo Terminal Yard

U

United States
Coast Guard

W

West Barge Mooring Area

Whataburger Field and Parking